National Scenic Trail • Mexico to Canada



History

Welcome

Zigzagging 2,650 miles (4,265 kilometers) from Mexico to Canada, the Pacific Crest National Scenic Trail (PCT) spans three states and crosses national monuments, national parks, national forests, Bureau of Land Management land, federally designated wilderness, state and county parks, and tribal lands. Along the way, it ascends more than 50 major mountain passes and skirts the shores of innumerable bodies of water. Diversity is a hallmark of the PCT. For example, on its route, temperatures can top 100°F in the deserts and drop below freezing in the mountains.

The trail's lowest point is 180 feet above sea level at the Columbia River Gorge between Oregon and Washington; its highest point is 13,153 feet at Forester Pass in California's Sierra Nevada. In all, the PCT encompasses the greatest elevation range of any national scenic



Mojave Desert near Tehachapi, CA

ecozones: alpine tundra (above timberline); subalpine forest; upper montane forest; lower montane forest; upper Sonoran (oak woodland, chaparral/grassland); and lower Sonoran (Mojave/Sonoran Deserts). Wildlife is abundant as the PCT weaves through the habitat of rattlesnakes, salamanders, eagles, roadrunners, coyotes, marmots, bear, elk, mountain goats, bobcats, cougars and other species. The trail is designated for pedestrian and equestrian traffic. Bicycles and motorized vehicles are not permitted.

Within a three to four hour driving distance of San Diego, Los Angeles, San Francisco, Sacramento, Portland and Seattle, the PCT is easily accessible and passes through magnificently untamed country. From yucca and cactus in southern California to alpine lichen in the Sierra Nevada; from lava flows in Oregon to glaciers in Washington; the PCT provides a unique opportunity to experience the range of terrain, flora and fauna that characterizes the western United States.











In 1932, Clarke founded the Pacific Crest Trail System Conference to lobby for and plan the trail. Founding members of the Conference included the Boy Scouts of America, the Young Men's Christian Association (YMCA) and a young photographer named Ansel Adams. During the summers of 1935 through 1938,



PCT sign in Washington being taken back by nature

Visionary Clinton Clarke with early trail pioneer and explorer Warren Rogers

more than 40 YMCA groups traveling in relays and carrying a logbook over 2,000 miles, hiked, explored and evaluated a trail route from Mexico to Canada. One YMCA staffer in particular, Warren Rogers, was instrumental in exploring sections of trail—a feat made all the more impressive because Rogers had been crippled by childhood polio. Today's PCT closely follows the route blazed by Rogers and the relays from the 1930s.

signed the National Trails System Act, which named the Appalachian Trail and the PCT as the first national scenic trails. The Act defined national scenic trails as "...extended trails so located as to provide for maximum outdoor recreation potential and for the conservation and enjoyment of the nationally significant scenic, historic, natural, or cultural qualities of the areas through which such trails may pass."

On October 2, 1968, President Lyndon Johnson

Over the next 20 years, land management agencies, the Pacific Crest Trail Association (PCTA), other organizations and countless volunteers constructed nearly 1,000 miles of trail. In 1993, at a golden spike ceremony in Soledad Canyon, CA, the PCT was officially declared complete.

The Trail Today

The U.S. Forest Service has overall responsibility for the PCT but trail operation is also shared by the National Park Service, Bureau of Land Management, California State Parks and the PCTA, as well as managers of the tribal, provincial, state and county lands through which the trail passes. For more information, contact the Pacific Crest Trail Program Manager, U.S. Forest Service, Pacific Southwest Regional Office, 1323 Club Drive, Vallejo, CA 94592.

The PCT is open to foot and horse travel and closed to motorized and mechanized travel (i.e., bicycles). There are a few locations where the PCT is routed on the shoulder of highways and across bridges with motorized travel. In these instances, recreationists should use extreme caution by traveling only in daylight and wearing bright clothing.

In some areas, the trail passes through privately owned lands. Although travel on the trail is not restricted, users need to respect the rights of the landowners.

Wilderness permits are required for most of the congressionally designated wildernesses through which the trail passes. In cooperation with federal agencies, the PCTA issues wilderness permits for trips of 500 or more continuous miles in a single trip on the PCT. Trail users planning to stay in developed campgrounds may be able to reserve campsites in advance. For detailed information on a particular location, please contact that recreation site directly.

Community, Magic and Culture of the PCT

The PCT is not simply a footpath from Mexico to Canada; it is a trail that connects landscapes, communities, and people. Each year, thousands of people from all over the world and from all walks of life embark on PCT journeys. These journeys may last a few

hours, a few days, or a few months.

Among the most inspiring PCT journeys are those that encompass the trail's entire 2,650mile length. Around springtime, at the PCT's southern terminus near Campo, CA, several hundred northbound hopefuls begin the adventure of a lifetime: a thru-hike. A thruhike is a continuous journey along the length of the PCT – a walk or horseback ride from Mexico to Canada, or from Canada to Mexico. Along the way, thru-hikers and thru-riders experience the serenity and fullness of life at nature's cadence and meet residents of nearby communities, who sometimes perform acts of profound generosity (called trail magic).

For many PCT users, trail magic is tangible evidence that the trail brings people together



Kings Canyon National Park, CA

own. Usually the term "trail magic" is used to describe the kindness of strangers, who sometimes come to be known as "trail angels." Trail magic may be as basic as the gift of a cold drink at a road crossing, or a ride into town from a trailhead. It may be a home cooked meal, a clean pair of socks, or a soft bed to sleep on for the night. It may be anything that infuses a hiker or rider with gratitude and faith in the human spirit.

in unique ways and has a culture all of its

Glacier Peak Wilderness, WA

Another core aspect of PCT life is the adoption of "trail names." Thru-hikers, thru-riders and others who trek long distances along the PCT often give themselves (or are given) new names - names that convey personal characteristics, personify the PCT's wonders, have a spiritual meaning, or are simply funny. Regardless of their origins, trail names are another way that trail users forge a community and make connections – with nature and each other.

To communicate up and down the trail, hikers and riders often use trail journals or registers.

Notebooks for this purpose can be found in special boxes on the trail itself, at trailheads, or in the businesses or post offices of local towns. In addition to serving as a trail grapevine, the notebooks are used to record feelings and aspirations, frustrations and fears, and more. Similarly, many PCT hikers and riders post writings on Internet sites, available for all trail enthusiasts to enjoy. Thus there is a continuous written record of trail life, penned by many authors.



"Cucumber Boy" near Mount Baden-Powell, CA

Join us for a peek into trail journals: "The fact that a footpath exists that stretches from

Mexico to Canada for 2,650 miles through mostly untrammeled wild landscape still astonishes me. That I was able to walk it (over 4 months and 6,300,000 steps!) seems like a dream. But the fact that my experiences on the PCT, and subsequently with the PCTA, changed the course of my life is a day-to-day reality."

- Angela "Foxtail Pine" Ballard, author

"So many dreams start from this unassuming spot [the PCT's southernmost point, Campo, CA]. I had expected to feel the spirits of hikers past... but instead I feel the spirits of those who have yet to start their journey. Good omen, my altimeter reads exactly 2915', the same elevation listed on the monument. I am in sync. Now how about a little hike to Canada."

- Mark "Cuddles" Votapeck, concert cellist



Survey marker etching, Soledad Canyon, CA

"The forest this morning reminded me of an over-sized playroom. [Crater Lake, OR] Logs lay fallen across the earth as though two giants had just begun a game of Pickup Sticks. Electriccolored mushrooms exploded from beneath the dirt in purple, yellow, and red. The trees, their trunks covered in knobs, resembled boa

constrictors finishing a recent meal. The pines

swayed and creaked in the breeze, groaning like

old, arthritic men. It was a landscape fertile for the

imagination." - Sharon "Cloudspotter" Allen

"There it was, a small, three-foot cement-rock monument, marking the PCT's 1993 completion [Soledad Canyon, CA]. The trail's intersection with Soledad Canyon is the PCT's equivalent of the Transcontinental Railroad's Promontory Point. A circular brass survey marker tops the mini-obelisk, and I take my stub pencil from my 'ten essential' ditty bag and make a trace drawing. Then I hike on."

- Barney "Scout" Mann, lawyer, hiking to fulfill a forty-year-old dream

"We finished! At last I'll be warm and dry. I kissed the monument [at the Canadian border] and we set up camp just inside Canada. I will be home - Mary "Scrambler" Chambers, completed her

PCT thru-hike when she was ten years old

"Today was one of my favorite days on the PCT. You find yourself in forest one moment and on steep granite walls the next [in Northern CA]. This section is full of variety, all fascinating and



Hopi Horse near North Cinder Peak with Mount Jefferson in the background, Mount Jefferson Wilderness, OR

beautiful. Many times I was reminded of the opening scene from The Sound of Music. Water is plentiful and it is a joy to drink as much as I want." - Suzanne "Tailwinds" Finney

"The three of us watched in silence as the last sliver of the sun slipped below the horizon [Mount Whitney, CA]. We talked as it fell, but at that moment, as if on cue, our words disappeared, lost in the awe, stolen by the beauty. Sometimes you simply stare."

– Daniel "Out of Order" Alvarez, Yale Law School graduate, wore his PCT hiking clothes under his graduation gown

"You may think one would get tired of so much scenery, day after day, but June and I will never get tired of the outdoors, the scenery or the clean mountain air out here. We may get bone weary and tired, from pushing so hard to make a schedule, but not of the scenery, horseback riding or outdoor life. We have a lot of fun when people we meet ask us where we are going, or where we rode in from. I just say, Canada, or Mexico, and grin, waiting for the next question, which isn't long in coming. It takes about five minutes before some of them believe us. Many are the hours that we have ridden in silent awe, as we look on nature wonders. When you ride across some of these meadows, no sound breaks the stillness, except the dull thud of the horses' feet, an occasional bridle chain tinkling and the creak of saddle leather." – Don Mulford, thru-rode the PCT with his wife



Equestrians in Vasquez Rocks Natural Area Park, CA



Glacier Peak Wilderness, WA

Volunteering The PCT was built with the sweat and determination of volunteers and government agencies sharing passion for a superior trail experience and the belief that building a trail from Mexico to Canada would benefit generations to come. It is this same passion that drives volunteers today. Whether it's building new sections of trail, enjoying incredible vistas and panoramas with friends, or giving back to the land and providing an experience for others, all volunteers play a

critical role in strengthening the PCT. Why we need your help: Heavy trail use, floods, fires and overgrown vegetation can cause tread erosion, trail blockage and, in some cases, permanent damage. The PCT is in constant need of maintenance and monitoring due to increased demand for recreation

opportunities and the loss of open space.

Working with agency partners, volunteers are the lifeblood of the trail. Each year volunteers through the Pacific Crest Trail Association (PCTA) provide support for more than 2,650 miles of trail annually through major rehabilitation projects, routine maintenance and additional administrative assistance.

How you can help: Whether you're an outdoor enthusiast and enjoy getting your hands dirty, or show your support behind a desk, ample opportunities exist for volunteering. The PCTA's coordinator of volunteer programs will put you in touch with local volunteers, leaders and projects near you. Contact the PCTA online at www.pcta.org or by phone at 916-285-1846.

• Be aware of natural hazards in your

environment. Be cautious and alert for

falling snags (dead trees) along the trail

• Be weather wise. Avoid bare ridge

tops, exposed places, lone trees, streams

and rocks during lightning storms. Find

shelter in a densely forested area at a lower

elevation. Even in the summer, exposure to

wind and rain can result in hypothermia.

how clean or pure stream water looks, it's

likely to contain water-borne parasites and

microorganisms that can cause discomfort

and sometimes serious illness. Pack your

water in, filter it, or purify it with

chemical treatment.

• Think before you drink! No matter

and in campsites and picnic areas. Avoid

camping in areas with large numbers of dead

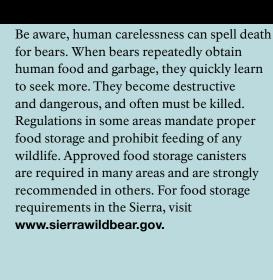


Volunteers south of Ebbetts Pass, CA

Evolution Lake, CA









NAACP youths from Vancouver, WA, help re-build an eroded section of the PCT

is a national education

program to lessen the

effects people have on

public lands, especially

Safety and Administrative Information

Know how to navigate: The PCT is not a blazed trail and may remain under snow much of the year. Users should be proficient in backcountry navigation and travel with appropriate topographic maps as well as a compass or GPS.

Plan for your trip: Knowledge of the area, weather, terrain and your limitations, plus a little common sense, can help to ensure a safe and enjoyable trip.

• Leave a copy of your itinerary with a responsible person. Include such details as where you are planning to travel, the equipment you're bringing, the weather you've anticipated and when you plan to

• Travel with a companion.



Leave No Trace Leave No Trace (LNT)



wilderness areas. LNT principles are guidelines to follow at all times to reduce the impact hundreds of thousands of visitors can



campsite or one hiker cutting a trail switchback may not seem significant, but thousands of such instances seriously degrade the outdoor experience for all. This means that practicing LNT is everyone's responsibility. **LNT Principles:**

have on natural resources. One poorly located

• Plan ahead and prepare

• Travel and camp on durable surfaces Dispose of waste properly Leave what you find

• Minimize campfire impacts Respect wildlife

• Be considerate of other visitors For further information on the LNT program,

please visit www.lnt.org.

Maps: The PCT Map Series, at a scale of one

inch to the mile, can be obtained by ordering

National Trails System



National Scenic Trails Pacific Crest Trail

Pacific Northwest Trail

- Arizona Trail Continental Divide Trail
- Ice Age Trail North Country Trail
- Natchez Trace Trail
- 9 Appalachian Trail
- The threats of commercial development and concern for recreational opportunities prompted Congress to pass the National Trails System Act in 1968. Today the National Trails System includes 11 national scenic trails (shown on the map). There are also 16 national historic trails and more than 900 national recreation

Black Bear (Ursus americanus)

trails (not shown on the map).

System and a list of all national and historic trails, visit www.nps.gov/nts.

For more information about the National Trails

Information and Publications Working with the U. S. Forest Service, the

Bureau of Land Management, the National Park Service and California State Parks, the PCTA is the primary non-profit champion and steward of the trail. The PCTA's mission is to protect, preserve and promote the trail for future generations. As part of this mission, PCTA volunteers donate thousands of hours each year to trail maintenance.

The PCTA is also the central clearinghouse for information regarding how to access the PCT. plan a trip on the PCT, trail conditions, and more.

Contact: Pacific Crest Trail Association, 1331

Garden Highway, Sacramento, CA 95833; 916-285-1846 or visit at www.pcta.org. **Trail conditions:** Visit PCTA's website or

II & III from Wilderness Press by Jeffrey P.

Schaffer, Ben Schifrin, Thomas Winnett, and

Ruby Johnson Jenkins and the Pacific Crest

are available for purchase.

<u>Trail Data Book</u> by Ben Go. Other guidebooks

call toll-free 888-728-7245 (1-888-PC-Trail). This service is supported by the U.S. Forest Service and is an excellent resource for current conditions including wildfire closures. Guidebooks: The Pacific Crest Trail vol. I,

from the PCT Store (**shop.pcta.org**), from the National Forest Store map sales (406-329-3024), or www.fs.fed.us/recreation/ nationalforeststore, under "Special Area Maps." The maps also are available at select outdoor recreation retail stores. **Websites:** Pacific Crest Trail Association:

www.pcta.org U.S. Forest Service: www.fs.fed.us/pct

Cover Photo: Cottonwood Pass, CA

National Scenic Trail • Mexico to Canada

OLYMPIC

NATIONAL

FOREST

SIUSLAW

NATIONAL

FOREST

ROGUE RIVER

SISKIYOU

NATIONAL

FOREST

MOUNT

BAKER-

SNOQUALMIE

NATIONAL

MOUNT RAINIER

GIFFORD

PINCHOT

FOREST

MOUNT

NATIONAL

FOREST

WILLAMETTE

NATIONAL

UMPQUA NATIONAL

ROGUE RIVER SISKIYOU

MENDOCINO

NATIONAL

San Francisco

T

ROGUE

RIVER -

TRINITY

LASSEN VOLCANIC NATIONAL PARK

NATIONAL

ARM SPRINGS

ESERVATION

NATIONAL

FREMONT-

WINEMA

FORESTS

MODOC

NATIONAL

FOREST

LASSEN

NATIONAL

FOREST

PLUMAS NATIONAL

FOREST

TAHOE

NATIONAL

FOREST >

ELDORADO

TAHOE

STANISLAUS

NATIONAL

FOREST

NATIONAL

CASCADES

NATIONAL

Goat Rocks

YAKAMA

INDIAN

RESERVATION

OKANOGAN-

WENATCHEE

NATIONAL

FOREST

0

Washington • 500 Miles



The PCT's northern terminus

The Washington section of the trail has several high passes and ridges. Lakeview Ridge (elev. 7,126') is the highest and is located only eight miles

including Alaska cedar and grand fir, are found in Washington. When visiting this section in September, visitors will be treated to brightly colored patches of western

before the Canadian border. A number of Alaskan and Canadian plants,

larch, whose deciduous needles turn bright yellow providing a colorful conclusion to

Chinook Pass, the trail skirts many lakes as it approaches the towering monarch

of the Cascades, Mount Rainier (elev. 14,410'). From Chinook Pass, the trail has an easy, rapid run to Interstate 90 at Snoqualmie Pass. This stretch presents many

private land clearcuts that offer little cover from the often present rain.

The North Cascades offer many challenges. Here, the PCT climbs up a deep

This section begins at the Bridge of the Gods (elev. 180'), on the Columbia River and ends at Monument 78 on the Canadian border (elev. 4,240'). An additional seven miles were added beyond the border by the Canadian government to provide access to Highway 3 in British Columbia's Manning Provincial Park (elev. 3,800').

Starting with a lengthy climb out of the Columbia River Gorge, the trail eventually reaches the crest near the Indian Heaven Wilderness, a lake-filled land abounding with huckleberries. Next, it rounds the base of mammoth

Mount Adams (elev. 12,276'). Just north lies the dramatically rugged Goat Rocks Wilderness and a traverse of the Packwood Glacier. The trail crosses Highway 12 at White Pass before encountering dozens of lakes in the William O. Douglas Wilderness. Between White Pass and Highway 410 at

Chikamin Ridge near Snoqualmie Pass



canyon to a high mountain pass, only to descend another deep canyon and repeat the cycle. The trail traverses popular Alpine Lakes, Henry M. Jackson and Glacier Peak Wildernesses before entering the Lake Chelan National Recreation Area, North Cascades National Park and Pasayten Wilderness. The prime attraction is Glacier Peak, and the rugged route around it offers a memorable experience to trail users. Not only is the North Cascades Range rugged, it is the wettest along the route, lying in a storm track most of the year. This precipitation has produced about 750 perennial snowfields and small glaciers, which collectively account for about half the snowfield area in the lower 48 states.

Goat Rocks Wilderness

Oregon • 458 Miles

the end of a thru-hike.

From near Siskiyou Summit (elev. 4,310') in southern Oregon to the Washington border, this section is both the shortest and the easiest to hike or ride. Oregon's Cascade Range is a subdued volcanic landscape, with a gentle crest that is fairly constant in elevation. The highest point in Oregon is an unnamed saddle (elev. 7,560') north of Mount Thielsen. Other volcanoes, including Mount McLoughlin, Mount Mazama (Crater Lake), Diamond Peak, the Three Sisters, Mount Washington, Three Fingered Jack, Mount Jefferson and Mount Hood, punctuate the skyline. The only major elevation change in Oregon is the 3,160 foot drop into the Columbia River Gorge crossing Interstate 84 and the Columbia River on the Bridge of the Gods (elev. 180').

Like the prominent volcanoes, many lakes in this section lure travelers onward. There are many opportunities to visit lakes in the Sky Lakes and Diamond Peak Wildernesses. The trail traverses Crater Lake National Park, where a

side trail leads to the rim for a spectacular view of this magnificent lake. More small lakes and ponds are found in the Three Sisters Wilderness, Mount Jefferson Wilderness and the adjacent Olallie Lake Scenic Area. In northern Oregon, the PCT has fewer lakes, although it provides

The chief attraction for this stretch is glacier-robed Mount Hood (elev. 11,239'), Oregon's largest and most active volcano. Heavy precipitation in this section produces dense, shady forests dominated by Douglas, silver and noble fir at lower elevations and subalpine fir nearer treeline. Plants include pinedrops, prince's pine and Oregon grape in the forested habitat. Pasque flower and fireweed frequent open spaces. Animals include mice, squirrels, beaver, fox, deer and elk. Songbirds pursue insects, while nutcrackers gorge themselves on pine seeds and grouse forage on the ground.



The lava fields of Brown Mountain with Mount McLoughlin



Bear Grass (Xerophyllum tenax)



Northern California • 409 Miles

North of Donner Summit (elev. 7,989'), old volcanic flows and sediments bury most of the ancient bedrock of the Sierra Nevada crest. Beyond the North Fork of the Feather River, the Sierra Nevada yields to the southern Cascade Range. Rich in nutrients, the volcanic soils here are at the optimal elevation to receive sufficient rainfall to produce lush forests. Other plants include lupine, paintbrush, larkspur, columbine, gooseberry and manzanita. Animals include raccoon, marten, mink, badger, fox, bobcat and the ever-present deer and black bear. In the fall, skies are often filled with migrating birds on their journey south along the Pacific Flyway. The PCT traverses Lassen Volcanic National Park and crosses Highway 89 midway through the southern Cascade Range. Nearby is Mount Lassen at elevation 10,457 feet.



North of the park, the PCT follows the extremely dry Hat Creek Rim toward majestic Mount Shasta, which dominates the skyline. The PCT turns west towards greener lands and drops to cross the Sacramento River (elev. 2,130') at Interstate 5. It then enters Castle Crags State Park and the Trinity Alps Wilderness. The trail reaches 7,600 feet in the mountains connecting the inland Cascade Range with the coastal ranges, winding north through the Marble Mountain Wilderness before descending to the Klamath River (elev. 1,370'). It climbs again to the crest of the Siskiyou Mountains and traverses east, entering Oregon near this section's end at Interstate 5 near Siskiyou Summit (elev. 4,310').



HUMBOLDT TOIYABE NATIONAL

NATIONAL

SIERRA

NATIONAL

FOREST


FOREST

Central California • 586 Miles

Starting from this section's lowest point at Walker Pass (elev. 5,246'), the trail enters a roadless and scenic area, hugging the relatively dry crest through the Chimney Peak Wilderness before reaching the South Fork of the Kern River near Kennedy Meadows. The route alternates between expansive meadows and conifer forests, and then embarks on a 3,300-foot ascent to Cottonwood Pass. To the north is the majestic, glaciated High Sierra. The glaciers formed shallow basins that filled with water to create thousands of lakes and tarns. In Sequoia National Park, the popular John Muir Trail descends

Burney Falls

from nearby Mount Whitney (elev. 14,494') to join the PCT. The two trails merge and share the same path for most of the way to Highway 120 in Yosemite National Park's lush Tuolumne Meadows (elev. 8,690'). Along this stretch, the route repeatedly descends deep canyons only to ascend to high saddles. The PCT crosses eight named passes above 11,000 feet in this section, the first being Forester Pass (elev. 13,153'), the highest point on the entire trail.



Mule Ears (Wyethia ovata)



section's end, north of the Granite Chief Wilderness.

View of Mount Russell from Lower Crabtree Meadows

After crossing Highway 108 at Sonora Pass (elev. 9,620'), the trail begins a generally subalpine, relatively level traverse that stays close to the Sierra crest until this section ends at Interstate 80 (elev. 7,200'). Volcanic rock formations can be found north of Yosemite, with increasing frequency from Sonora Pass to Echo Summit at Highway 50, and again near this

Plants in this section include corn lily, snow plant, red fir, Jeffrey and ponderosa pine at lower levels; and mule ears, mountain hemlock and weather-twisted white bark pines near treeline. Animals include marmot, coyote, deer and black bear. Mountain chickadee, junco, Steller's jay, Clark's nutcracker and red-tailed hawks serenade visitors' ears.

Southern California • 697 Miles

The PCT begins on a low hill near Campo (elev. 2,915'), a small town near the Mexican border. It then passes through Lake Morena County Park, tunnels beneath Interstate 8, and climbs through chaparral, scrub oak and pines to the rim of the Laguna Mountains. The trail dips into Anza-Borrego Desert State Park at Scissors Crossing, and then winds through the San Felipe Hills and lesser mountains of the Cleveland National Forest before crossing Highway 74 at 4,900 feet and climbing the backbone of the San Jacinto Mountains. It reaches its highest point in this section at 9,030 feet shortly before it plunges to its lowest point, crossing beneath Interstate 10 at broad San Gorgonio Pass (elev. 1,190').

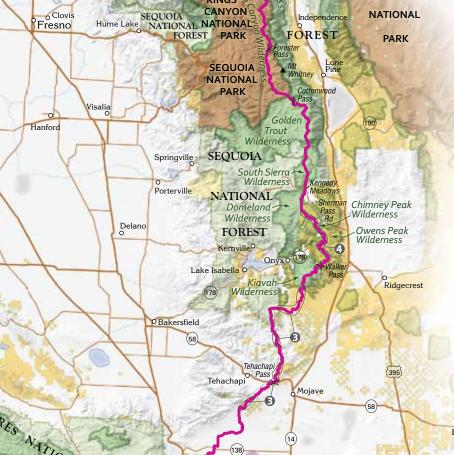


From here, the PCT climbs steeply to the crest of two east/ The PCT's southern terminus west-oriented ranges, San Bernardino and San Gabriel ranges, often under welcome forest shade. It passes near Big Bear Lake and Lake Arrowhead before crossing Interstate 15 at Cajon Pass near Silverwood Lake State Recreation Area. The vistas from the trail in these mountains include the Los Angeles Basin and Mojave Desert. To the west of Mount Baden-Powell and the Angeles Crest National Scenic Byway, the trail descends to Highway 14 at Agua Dulce, and then traverses the often brushy landscape of the Sierra Pelona. It continues north for a typically hot and dry hike across the San Andreas Fault Zone and western arm of the Mojave Desert before climbing into the Tehachapi Mountains, where it crosses Highway 58 and enters the Sierra Nevada.

The southern California section ends where the trail crosses Highway 178 at Walker Pass (elev. 5,246'). The mountains of this section are bounded by faults that have been active in recent geologic time. Animals in this section include lizards, rodents, snakes, coyotes and cougars. Hummingbirds can be seen darting about, gathering nectar.

> Flora encountered generally include desert scrub, chaparral or oak, with forests only at the higher elevations. Trailside water is often scarce in this section, particularly in summer, when temperatures range from the 8os to the low 100s.





NATIONAL

DEATH

VALLEY

Pacific Crest National Scenic Trail National Forest / **National Forest Wilderness**

LOS PADRES

NATIONAL

FOREST

Bureau of Land Management (BLM) / Bureau of Land Management Wilderness **BLM Offices that Manage Pacific Crest Trail Segments**


 Palm Springs -South Coast Field Office 4 Bakersfield Field Office El Centro Field Office 6 Alturas Field Office Ridgecrest Field Office 6 Ashland Resource Area

National Park Wilderness

Tribal Lands

State or Provincial Park* County/Municipal Areas* Other Designated Area*

*These areas are shown on this map only if they fall on, or are close to, the PCT.









CHANNEL ISLANDS NATIONAL PARK



NATIONAL



Silverwood Lake

BERNARDINO

NATIONAL



MEXICO

Joshua Tree (Yucca breviflora) near Walker Pass