



# Bike Trails and Campgrounds

## Eldorado National Forest

### Pacific Ranger District



### Union Valley Bike Trail Information

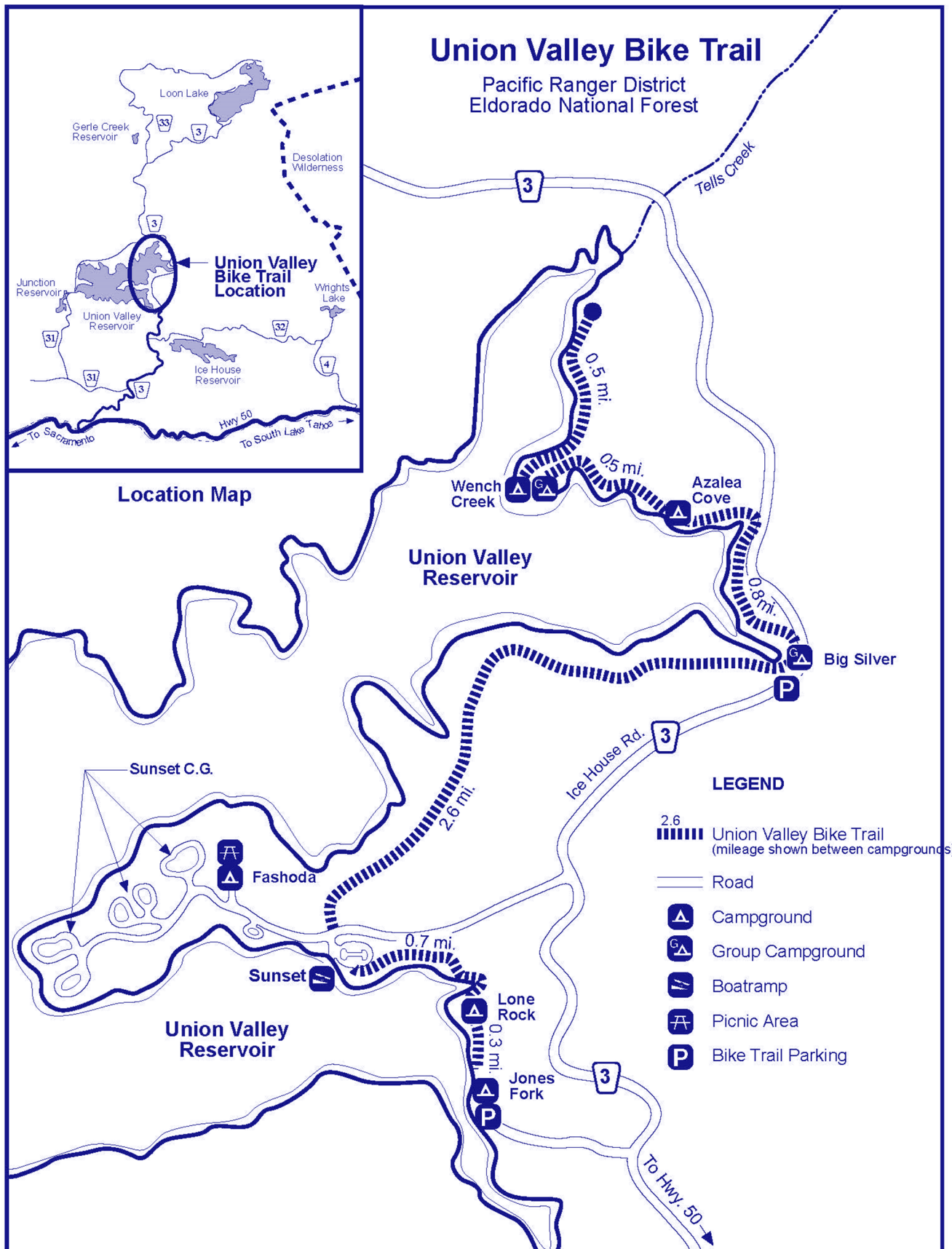
**LOCATION:** 23 miles east of Placerville on Highway 50 and 14 miles north on Ice House Road. (Forest Rd 3).

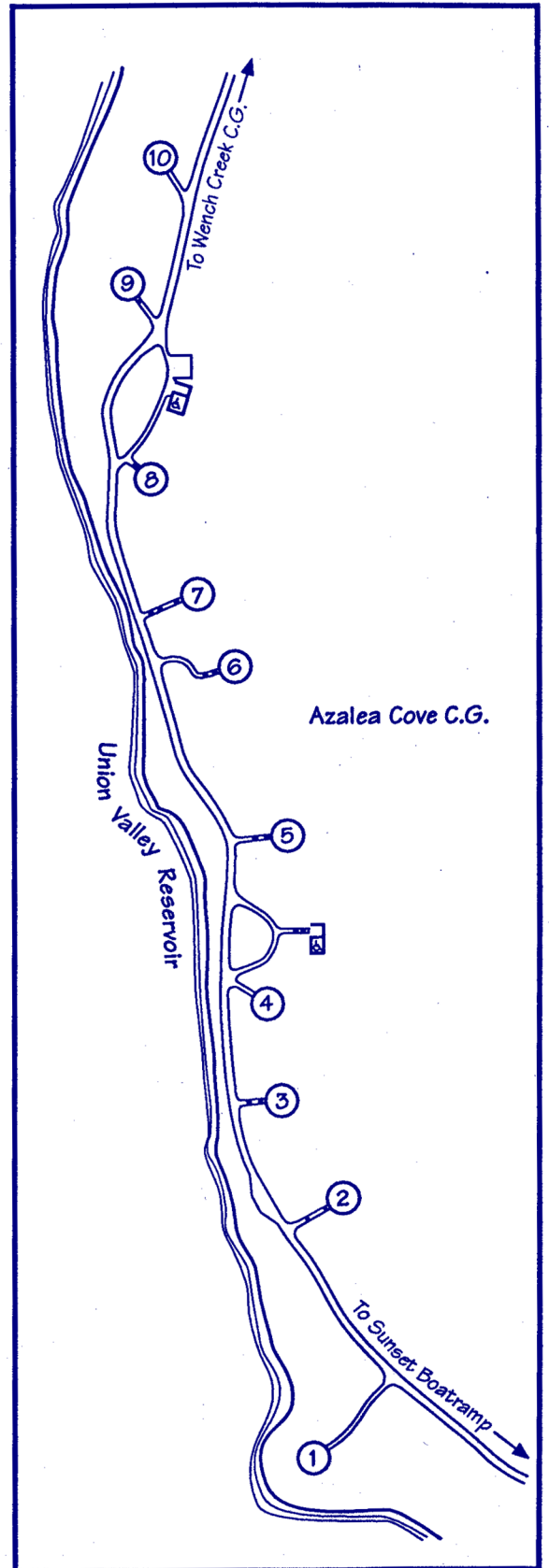
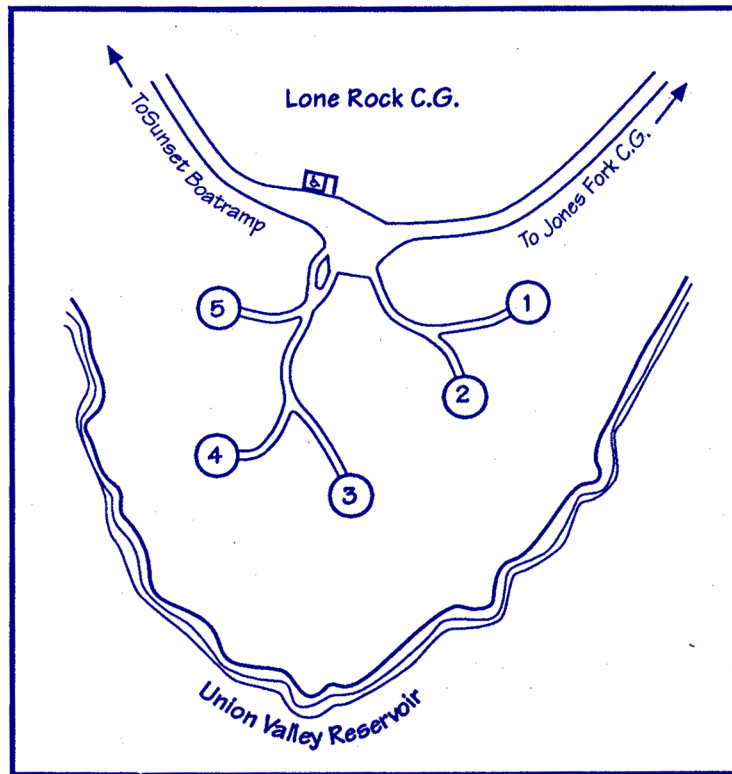
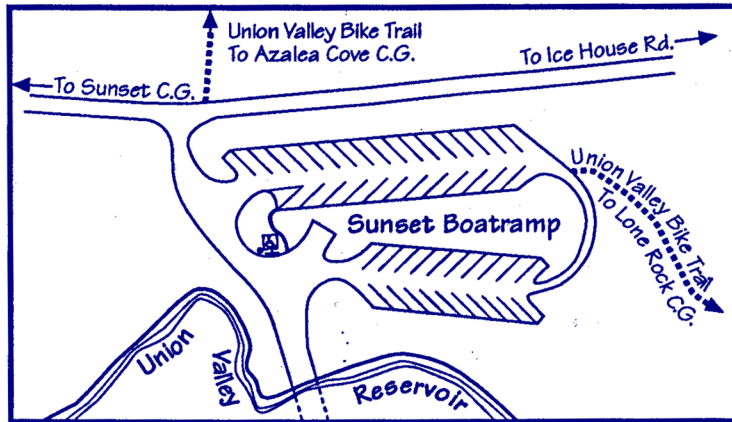
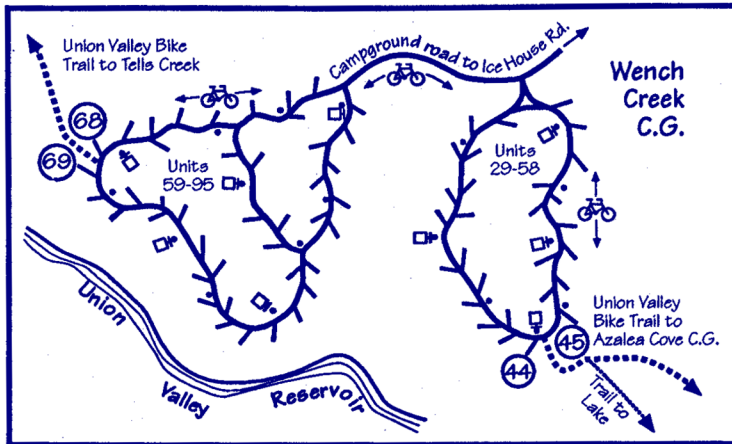
- ◆ **Distance** (one way): 5.8 miles between Jones Fork Campground and Wench Creek Campground. 0.8 miles between Wolf Creek Campground and Yellowjacket Campground.
- ◆ **Difficulty:** Easy. The trail is a paved, two lane bikeway with a few short, steep grades.
- ◆ **Parking Areas:** Jones Fork Campground, Sunset Boatramp, Big Silver Group Campground, and Wench Cr CG area.
- ◆ **Water:** Bring water.
- ◆ **Motor Vehicles** and horses are prohibited on the bike trail: access is by bicycle or foot only.
- ◆ **Reservations:** Call 1-877-444-6777 or via Internet at [www.Recreation.gov](http://www.Recreation.gov).
- ◆ **\* Check ahead.** Campfires may not be allowed during fire restrictions.

Nearby Campgrounds						
	Jones Fork*	Lone Rock*	Sunset/ Fashoda	Big Silver Group*	Azalea Cove*	Wench Creek
Number of Sites	10	5	131/30	1-50 person group	10	100 family sites 2-50 person groups
Access	Vehicle	Bike, Foot, or Boat	Vehicle	Vehicle	Bike, Foot, or Boat	Vehicle
Nearest Parking	Campground	Jones Fork	Boatramp	Campground	Azalea Parking, at Big Silver	Campground
Accessibility - Units	No	Yes	Site #1 Fashoda	Yes	Yes	No
Accessibility - Toilets	Yes	Yes	Fashoda Only	Yes	Yes	No
Toilet Type	Vault	Vault	Vault	Vault	Vault	Vault/ Flush
Reservations	No	No	Yes (some )	Required	No	Req. for group
Fee	Yes	No	Yes	Yes	No	Yes
Showers	At Fashoda	At Fashoda	At Fashoda	At Fashoda	At Fashoda	At Fashoda
Piped Water	No	No	Yes	No	No	Yes
Picnic Tables	Yes	Yes	Yes	Yes	Yes	Yes
Grills	No	No	Yes	Yes	No	Yes
Fire Rings	Yes	Yes	Yes	Yes	Yes	Yes
Garbage Service	Yes	No	Yes	Yes	No	Yes
Bear Boxes	Yes	Yes	Yes	No	No	No

USDA is an equal opportunity provider and employer.



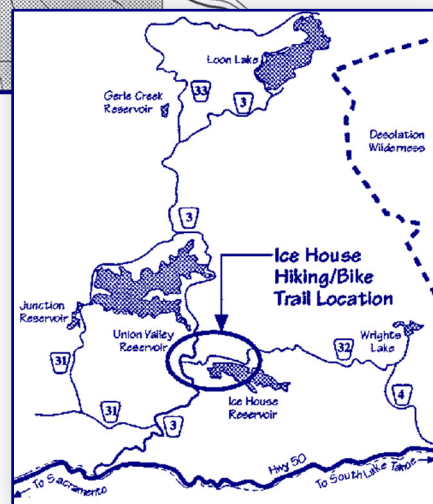
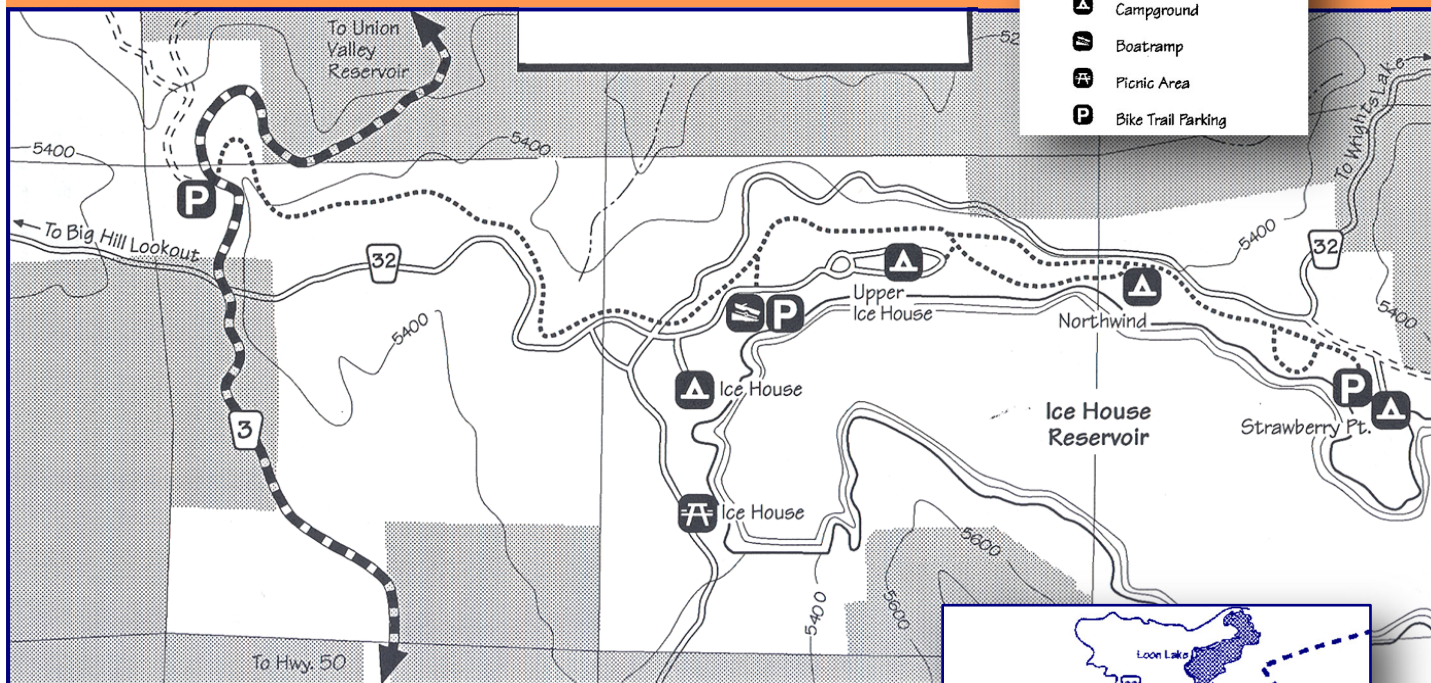






## Ice House Bike Trail Information

**LOCATION:** 23 miles east of Placerville on Highway 50, 11 miles north on Ice House Road (Forest Road 3 ), and 2 miles east on the Wrights Lake Tie road to Ice House Reservoir.



### Nearby Campgrounds

	Ice House	Northwind*	Strawberry*
Number of Sites	83	9 (1 double)	10
Access	Vehicle	Vehicle	Vehicle
Nearest Parking	Boatramp	Campground Entrance	Campground Entrance
Reservation System	Yes	No	No
Fee	Yes	Yes	Yes
Piped Water	Yes	No	No

- ◆ **Distance** (one way): 2.0 miles from Ice House Campground to Strawberry Campground.
- ◆ **Difficulty:** Easy/Moderate. The trail is a dirt trail with a few short, steep grades.
- ◆ **Parking Areas:** Ice House Boatramp, Northwind Campground, and Strawberry Campground.
- ◆ **Restrooms:** Available at all campgrounds along the trail.
- ◆ **Water:** Bring water.
- ◆ **Motor Vehicles** are prohibited on the Bike Trail: access is by bicycle, horse, or foot only.
- ◆ **Reservations** can be made for Ice House Campground by calling 1-877-444-6777 or via Internet at [www.Recreation.gov](http://www.Recreation.gov).
- ◆ \* Check ahead. Campfires may not be allowed during fire restrictions.

**Information Contact:**  
**Placerville Ranger District**  
 4260 Eight Mile Road  
 Camino, CA 95709  
 (530) 644-2324