erutiusingA to tremtraged setsts betinU Forest 🚳 Service

01 July 2022 **SAXT** America's Great Outdoors



National Grassland Caddo Grasslands in Texas & steeror lenoiteN qsM ∋sU Motor Vehicle

INFORMATION SOURCES

Caddo/LBJ National Grasslands 1400 N. US 81/287 P.O. Box 507 Decatur, TX 76234 (940) 627-5475

National Forests & Grasslands in Texas 2221 N. Raguet St. Lufkin, TX 75904 (936) 639-8501

www.fs.fed.us/r8/texas

IN CASE OF EMERGENCY, CONTACT:

Dial 911

or

Fannin County Sheriff (903) 588-2143

OPERATOR RESPONSIBILITIES

Operating a motor vehicle on National Forest System roads, National Forest System trails, and in areas on National Forest System lands carries a greater responsibility than operating that vehicle in a city or other developed setting. Not only must you know and follow all applicable traffic laws, you need to show concern for the environment as well as other forest users. The misuse of motor vehicles can lead to the temporary or permanent closure of any designated road, trail, or area. As a motor vehicle operator, you are subject to State traffic law, including State requirements for licensing, registration, and operation of the vehicle in question.

Motor vehicle use, especially off-highway vehicle use, involves inherent risks that may cause property damage, serious injury, and possibly death to participants. Drive cautiously and anticipate rough surfaces and features, such as snow, mud, vegetation, and water crossings common to remote driving conditions. By your participation, you voluntarily assume full responsibility for these damages, risks, and dangers. Take care at all times to protect yourself and those under your responsibility.

Much of the Caddo National Grassland is remote. Medical assistance may not be readily available. Cellular telephones do not work in many areas of the Caddo National Grassland. Take adequate food, water, firstaid supplies, and other equipment appropriate for the conditions and expected weather.


ALWAYS REMEMBER TO RESPECT PRIVATE LAND! PROTECT YOUR PRIVILEGE. STAY ON DESIGNATED ROADS, TRAILS AND IN DESIGNATED AREAS.

Read and understand this map in its entirety. If you have questions, please contact the Caddo National Grassland for clarification.

As a motor vehicle operator on a National Forest System road, trail, or area, you must comply with this map, as well as all Federal, State, and local laws and regulations.

PURPOSE AND CONTENTS OF THIS MAP

The designations shown on this motor vehicle 1300000 use map (MVUM) were made by the responsible official pursuant to 36 CFR 212.51; are effective as of the date on the front cover of this MVUM; and will remain in effect until superceded by next year's MVUM.



It is the responsibility of the user to acquire the current MVUM. This MVUM shows the National Forest System roads, National Forest System trails, and the areas on National Forest System lands in the Caddo National Grassland that are designated for motor vehicle use pursuant to 36 (CFR) 212.51. This MVUM also identifies the vehicle classes allowed on each route and in each area; and any seasonal restrictions that apply on 1290000 those routes and in those areas.

Designation of a road, trail, or area for motor vehicle use by a particular class of vehicle under 36 CFR 212.51 should not be interpreted as encouraging or inviting use or implying that the road, trail, or area is passable, actively maintained, or safe for travel. Motor vehicle designations include parking along designated routes and at facilities associated with designated routes when it is safe to do so and when not causing damage to National Forest System resources. Seasonal weather conditions and natural events may render designated roads and trails impassable for extended periods. Designated areas may contain dangerous or impassable terrain. Many designated roads and trails may be passable only by high-clearance vehicles or four-wheel-drive vehicles. Maintenance of designated roads and trails will depend on available resources, and many may receive little maintenance.

This motor vehicle use map identifies those roads, trails, and areas designated for the motor 1280000 vehicle use under 36 CFR 212.51 for the purpose of enforcing the prohibition at 36 CFR 261.13. This is a limited purpose. The other public roads are shown for information and navigation purposes only and are not subject to designation 33°37'30"N under the Forest Service travel management regulation.

These designations apply only to National Forest System roads, National Forest System trails, and areas on National Forest System lands.

PROHIBITIONS It is prohibited to possess or operate a

motor vehicle on National Forest System lands on the Caddo National Grassland other than in accordance with these designations (36 CFR 261.13).

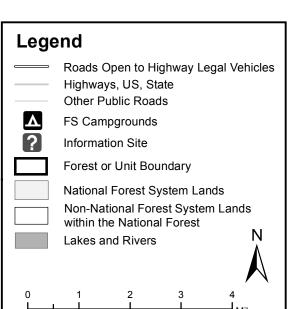
Violators of 36 CFR 261.13 are subject to a fine of up to \$5,000, imprisonment for up to 6 months or both (18 U.S.C. 3571(e)). This prohibition applies regardless of the presence or absence of signs.

This map does not display nonmotorized uses, over-snow uses, or other facilities and attractions on the Caddo National Grassland. Obtain forest visitor information from the local national forest office

Designated roads, trails, and areas may also be subject to temporary, emergency closures. As a visitor, you must comply with signs notifying you of such restrictions. A national forest may issue an order to close a road, trail, or area on a temporary basis to protect the life, health, or safety of forest visitors or the natural or cultural resources in these areas. Such temporary and/or emergency closures are consistent with the Travel Management Rule (36 CFR 212.52 (b), 36 CFR 261 subpart B).

The designation "road or trail open to all motor vehicles" does not supersede State traffic law.

The U.S. Department of Agriculture (USDA) prohibits
discrimination in all its programs and activities on the basis
of race, color, national origin, age, disability, and where
applicable, sex, marital status, familial status, parental
status, religion, sexual orientation, genetic information,
political beliefs, reprisal, or because all or part of an
individual's income is derived from any public assistance
program. (Not all prohibited bases apply to all programs.)
Persons with disabilities who require alternative means for
communication of program information (Braille, large print,
audiotape, etc.) should contact USDA's TARGET Center
at (202) 720-2600 (voice and TDD). To file a complaint of
discrimination, write to USDA, Director, Office of Civil
Rights, 1400 Independence Avenue, S.W., Washington,
D.C. 20250-9410, or call (800) 795-3272 (voice) or (202)
720-6382 (TDD). USDA is an equal opportunity provider
and employer.



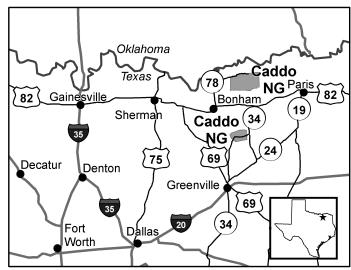


EXPLANATION OF LEGEND ITEMS Roads Open to Highway Legal Vehicles Only:

These roads are open only to motor vehicles licensed under State law for general operation on all public roads within the State.

Other Public Road: Highways, U.S., State Other Public Roads

These symbols are used to show routes that the Forest Service does have not jurisdiction over and has not designated for motorized use. These symbols are part of the reference layers showing connections to towns and cities outside the forest boundary.





Travel and recreate with minimum impact. Respect the environment and the rights of others. Educate yourself plan and prepare before you go. Allow for future use of the outdoors by leaving it better than you found it.

For more information on Tread Lightly!, go to www.treadlightly.org or call 1-800-966-9900.

Discover the rewards of responsible recreation.

