


Welcome

Zigzagging 2,650 miles (4,265 kilometers) from Mexico to Canada, the Pacific Crest National Scenic Trail (PCT) spans three states and crosses national monuments, national parks, national forests, Bureau of Land Management land, federally designated wilderness, state and county parks, and tribal lands. Along the way, it ascends more than 50 major mountain passes and skirts the shores of innumerable bodies of water. Diversity is a hallmark of the PCT. For example, on its route, temperatures can top 100°F in the deserts and drop below freezing in the mountains.

The trail's lowest point is 180 feet above sea level at the Columbia River Gorge between Oregon and Washington; its highest point is 13,153 feet at Forester Pass in California's Sierra Nevada. In all, the PCT encompasses the greatest elevation range of any national scenic trail, traversing six of North America's



Mojave Desert near Tehachapi, CA

seven ecozones: alpine tundra (above timberline); subalpine forest; upper montane forest; lower montane forest; upper Sonoran (oak woodland, chaparral/grassland); and lower Sonoran (Mojave/Sonoran Deserts). Wildlife is abundant as the PCT weaves through the habitat of rattlesnakes, salamanders, eagles, roadrunners, coyotes, marmots, bear, elk, mountain goats, bobcats, cougars and other species. The trail is

designated for pedestrian and equestrian traffic. Bicycles and motorized vehicles are not permitted.

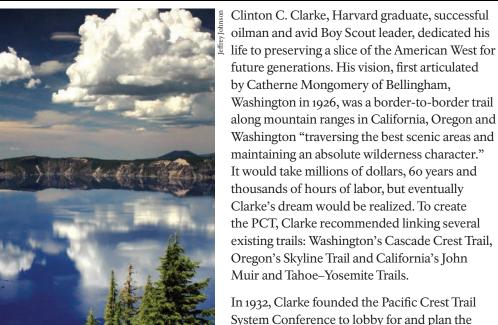
Within a three to four hour driving distance of San Diego, Los Angeles, San Francisco, Sacramento, Portland and Seattle, the PCT is easily accessible and passes through magnificently untamed country. From yucca and cactus in southern California to alpine lichen in the Sierra Nevada; from lava flows in Oregon to glaciers in Washington; the PCT provides a unique opportunity to experience the range of terrain, flora and fauna that characterizes the western United States.



Crater Lake, OR







History

System Conference to lobby for and plan the trail. Founding members of the Conference included the Boy Scouts of America, the Young Men's Christian Association (YMCA) and a young photographer named Ansel Adams. During the summers of 1935 through 1938, more




PCT sign in Washington being taken back by nature



Visionary Clinton Clarke with early trail

Warren Rogers



than 40 YMCA groups, traveling in relays and carrying a logbook over 2,000 miles, hiked, explored and evaluated a route for the trail from Mexico to Canada. One YMCA staffer in particular, Warren Rogers, was instrumental in exploring sections of trail after they had been mapped out—a feat made all the more impressive because Rogers had been crippled by childhood polio. Today's PCT closely follows the route blazed by Rogers and the relays from the 1930s.

On October 2, 1968, President Lyndon Johnson signed the National Trails System Act, which named the Appalachian Trail and the PCT as the first national scenic trails. The Act defined national scenic trails as "...extended trails so located as to provide for maximum outdoor recreation potential and for the conservation and enjoyment of the nationally significant scenic, historic, natural, or cultural qualities of the areas through which such trails may pass."

Over the next 20 years, land management agencies, the Pacific Crest Trail Association (PCTA), other organizations and countless volunteers constructed nearly 1,000 miles of trail. In 1993, at a golden spike ceremony in Soledad Canyon, CA, the PCT was officially declared complete.

The U. S. Forest Service has overall responsibility for the PCT but trail operation is also shared by the National Park Service, Bureau of Land Management, California State Parks and the PCTA, as well as managers of the tribal, provincial, state and county lands through which the trail passes. For more information, contact the Pacific Crest Trail Program Manager, U.S. Forest

Service, Pacific Southwest Regional Office,

1323 Club Drive, Vallejo, CA 94592.

The Trail Today

The PCT is open to foot and horse travel and closed to motorized and mechanized travel (i.e., bicycles). There are a few locations where the PCT is routed on the shoulder of highways and across bridges with motorized travel. In these instances, recreationists should use extreme caution by traveling only

in daylight and wearing bright clothing.

In some areas, the trail passes through privately owned lands. Although travel on the trail is not restricted, users need to respect the rights of the landowners.

Wilderness permits are required for most of the congressionally designated wildernesses through which the trail passes. In cooperation with federal agencies, the PCTA issues wilderness permits for trips of 500 or more continuous miles in a single trip on the PCT. Trail users planning to stay in developed campgrounds may be able to reserve campsites in advance. For detailed information on a particular location, please contact that recreation site directly.

Community, Magic, and Culture of the PCT

Mexico to Canada; it is a trail that connects landscapes, communities, and people. Each year, thousands of people from all over the world and from all walks of life embark on PCT journeys. These journeys may last a few hours, a few days, or a few months.

Among the most inspiring PCT journeys are those that encompass the trail's entire 2,650mile length. Around springtime, at the PCT's southern terminus near Campo, CA, several hundred northbound hopefuls begin the adventure of a lifetime: a thru-hike. A thruhike is a continuous journey along the length of the PCT – a walk or horseback ride from Mexico to Canada, or from Canada to Mexico. Along the way, thru-hikers and thru-riders experience the serenity and fullness of life at nature's cadence and meet residents of nearby communities, who sometimes perform acts of profound generosity (called trail magic).

For many PCT users, trail magic is tangible evidence that the trail brings people together in unique ways and has a culture all of its



Goat Rocks Wilderness, WA, with Mount Rainier in the background

Kings Canyon National Park, CA

to describe the kindness of strangers, who sometimes come to be known as "trail angels." Trail magic may be as basic as the gift of a cold drink at a road crossing, or a ride into town from a trailhead. It may be a home cooked meal, a clean pair of socks, or a soft bed to sleep on for the night. It may be anything that infuses a hiker or rider with gratitude and faith in the human spirit.

Glacier Peak Wilderness, WA

Another core aspect of PCT life is the adoption of "trail names." Thru-hikers, thru-riders and others who trek long distances along the PCT often give themselves (or are given) new names - names that convey personal characteristics, personify the PCT's wonders, have a spiritual meaning, or are simply funny. Regardless of their origins, trail names are another way that trail users forge a community and make connections – with nature and each other.

To communicate up and down the trail, hikers and riders take to the Internet, social media and blogs. They text one another. They send letters ahead. And they make

> great use of the more rustic trail registers, leaving notes to others who may be coming up behind them about their plans or location. These records capture their feelings and aspirations, frustrations and fears, and more. They make a great, sharable record of one's journey and together capture a snapshot of the PCT experience year after year.



"Cucumber Boy" near Mount Baden-Powell, CA

Join us for a peek into trail journals:

"The fact that a footpath exists that stretches from Mexico to Canada for 2,650 miles through mostly untrammeled wild landscape still astonishes me. That I was able to walk it (over 4 months and 6,300,000 steps!) seems like a dream. But the fact that my experiences on the PCT, and subsequently with the PCTA, changed the course of my life is a day-to-day reality."

- Angela "Foxtail Pine" Ballard, author

"So many dreams start from this unassuming spot [the PCT's southernmost point, Campo, CA]. I had expected to feel the spirits of hikers past... but instead I feel the spirits of those who have yet to start their journey. Good omen, my altimeter reads exactly 2915', the same elevation listed on the monument. I am in sync. Now how about a little hike to Canada."

> - Mark "Cuddles" Votapeck, concert cellist



Survey marker etching Soledad Canyon, CA

"The forest this morning reminded me of an oversized playroom [Crater Lake, OR]. Logs lay fallen across the earth as though two giants had just begun a game of Pickup Sticks. Electric-colored mushrooms exploded from beneath the dirt in purple, yellow, and red. The trees, their trunks covered in knobs, resembled boa constrictors finishing a recent meal. The pines swayed and creaked in the breeze, groaning like old, arthritic men. It was a landscape fertile for the imagination."

- Sharon "Cloudspotter" Allen

"There it was, a small, three-foot cement-rock monument, marking the PCT's 1993 completion [Soledad Canyon, CA]. The trail's intersection with Soledad Canyon is the PCT's equivalent of the Transcontinental Railroad's Promontory Point. A circular brass survey marker tops the mini-obelisk, and I take my stub pencil from my 'ten essential' ditty bag and make a trace drawing. Then I hike on."

hiking to fulfill a forty-year-old dream

- Barney "Scout" Mann, lawyer,

"We finished! At last I'll be warm and dry. I *kissed the monument [at the Canadian border]* and we set up camp just inside Canada. I will be home soon.'

> - Mary "Scrambler" Chambers, completed her PCT thru-hike when she was ten years old

"Today was one of my favorite days on the PCT. You find yourself in forest one moment and on steep granite walls the next [in Northern CA]. This section is full of variety, all fascinating and beautiful. Many times I was reminded of the opening scene from The Sound of Music. Water is plentiful and it is a joy to drink as

- Suzanne "Tailwinds" Finney



Hopi Horse near North Cinder Peak with Mount Jefferson in the background, Mount Jefferson Wilderness, OR


"The three of us watched in silence as the last sliver of the sun slipped below the horizon [Mount Whitney, CA]. We talked as it fell, but at that moment, as if on cue, our words disappeared, lost in the awe, stolen by the beauty. Sometimes you

> - Daniel "Out of Order" Alvarez, Yale Law School graduate, wore his PCT hiking clothes under his law school graduation gown

"You may think one would get tired of so much scenery, day after day, but June and I will never get tired of the outdoors, the scenery or the clean mountain air out here. We may get bone weary and tired, from pushing so hard to make

a schedule, but not of the scenery, horseback riding or outdoor life. We have a lot of fun when people we meet ask us where we are going, or where we rode in from. I just say, Canada, or Mexico, and grin, waiting for the next question, which isn't long in coming. It takes about five minutes before some of them believe us. Many are the hours that we have ridden in silent awe, as we look on nature wonders. When you ride across some of these meadows, no sound breaks the stillness, except the dull thud of the horses' feet, an occasional bridle chain tinkling and the creak of saddle leather."

> - Don Mulford, thru-rode the PCT with his wife



Equestrians in Vasquez Rocks Natural Area Park, CA



Glacier Peak Wilderness, WA

Volunteering The PCT was built with the sweat and determination of volunteers and government agencies sharing passion for a superior trail experience and the belief that building a trail from Mexico to Canada would benefit generations to come. It is this same passion that drives volunteers today. Whether it's building new sections of trail, enjoying incredible vistas and panoramas with friends, or giving back to the land and providing an experience for others, all volunteers play a critical role in

strengthening the PCT. Why we need your help: Heavy trail use, floods, fires and overgrown vegetation can cause tread erosion, trail blockage and, in some cases, permanent damage. The PCT is in constant need of maintenance and monitoring

due to increased demand for recreation opportunities and the loss of open space.

Working with agency partners, volunteers are the lifeblood of the trail. Each year volunteers through the Pacific Crest Trail Association (PCTA) provide tens of thousands of hours of support for more than 2,650 miles of trail annually through major rehabilitation projects, routine maintenance and additional administrative assistance.

How you can help: Whether you're an outdoor enthusiast and enjoy getting your hands dirty, or show your support behind a desk, ample opportunities exist for volunteering. The PCTA's coordinator of volunteer programs will put you in touch with local volunteers, leaders and projects near you. Contact the PCTA online at www.pcta.org or by phone at 916-285-1846.



Volunteers south of Ebbetts Pass, CA

Evolution Lake, CA





Students from the Environmental Charter High School in Los Angeles help to maintain a fire-impacted section of the PCT.

Safety and Administrative Information

Know how to navigate: The PCT is not a blazed trail and may remain under snow much of the year. Users should be proficient in backcountry navigation and travel with appropriate topographic maps as well as a compass or GPS.

Plan for your trip: Knowledge of the area, weather, terrain and your limitations, plus a little common sense, can help to ensure a safe and enjoyable trip.

• Leave a copy of your itinerary with a responsible person. Include such details as where you are planning to travel, the equipment you're bringing, the weather you've anticipated and when you plan to return.

• Travel with a companion.

• Be aware of natural hazards in your environment. Be cautious and alert for falling snags (dead trees) along the trail and in campsites and picnic areas. Avoid camping in areas with large numbers of dead trees.

• Be weather wise. Avoid bare ridge tops, exposed places, lone trees, streams and rocks during lightning storms. Find shelter in a densely forested area at a lower elevation. Even in the summer, exposure to wind and rain can result in hypothermia.

• Think before you drink! No matter how clean or pure stream water looks, it's likely to contain water-borne parasites and microorganisms that can cause discomfort and sometimes serious illness. Pack your water in, filter it, or purify it with chemical treatment.





Be aware, human carelessness can spell death for bears. When bears repeatedly obtain human food and garbage, they quickly learn to seek more. They become destructive and dangerous, and often must be killed. Regulations in some areas mandate proper food storage and prohibit feeding of any wildlife. Approved food storage canisters are required in many areas and are strongly recommended in others. For food storage requirements in the Sierra, visit www.sierrawildbear.gov.


Leave No Trace (LNT)

Leave No Trace



is a national education program to lessen the effects people have on leave no trace public lands, especially CENTER FOR OUTDOOR ETHICS wilderness areas. LNT principles are guidelines

to follow at all times to reduce the impact hundreds of thousands of visitors can have on



natural resources. One poorly located campsite or one hiker cutting a trail switchback may not seem significant, but thousands of such instances seriously degrade the outdoor experience for all. This means that practicing LNT is everyone's responsibility.

LNT Principles: • Plan ahead and prepare

• Travel and camp on durable surfaces • Dispose of waste properly

• Leave what you find

• Minimize campfire impacts Respect wildlife

• Be considerate of other visitors

For further information on the LNT program, please visit www.lnt.org.

National Trails System



National Scenic Trails

- Arizona Trail
- Ice Age Trail
- North Country Trail
- Potomac Heritage Trail New England Trail
- Pacific Crest Trail
- Pacific Northwest Trail
- Continental Divide Trail
- Appalachian Trail
- The threats of commercial development and concern for recreational opportunities prompted Congress to pass the National Trails System Act in 1968. Today the National Trails System includes 11 national scenic trails (shown on the map). There are also 16 national historic trails and more than 900 national
- Trails System and a list of all national and historic trails, visit www.nps.gov/nts

recreation trails (not shown on the map).

For more information about the National

Information and Publications Working with the U. S. Forest Service, the

Bureau of Land Management, the National Park Service and California State Parks, the PCTA is the primary non-profit champion and steward of the trail. The PCTA's mission is to protect, preserve and promote the trail for future generations. As part of this mission, PCTA volunteers donate thousands of hours each year to trail maintenance.

The PCTA is also the central clearinghouse for information regarding how to access the PCT, plan a trip on the PCT, trail conditions, Garden Highway, Sacramento, CA 95833; 916-285-1846 or visit at **www.pcta.org**.

Contact: Pacific Crest Trail Association, 1331

Trail conditions: Visit PCTA's website or call toll-free 888-728-7245 (1-888-PC-Trail). This service is supported by the U.S. Forest Service and is an excellent resource for current

conditions including wildfire closures. Guidebooks: The Pacific Crest Trail, vol. I, II & III from Wilderness Press by Jeffrey P. Schaffer, Ben Schifrin, Thomas Winnett, and Ruby Johnson Jenkins and the Pacific Crest

<u>Trail Data Book</u> by Ben Go. Other guidebooks

are available for purchase.

Maps: The PCT Map Series, at a scale of one inch to the mile, can be obtained by ordering from the PCT Store (**shop.pcta.org**), from the National Forest Store map sales (406-329-3024), or www.fs.fed.us/recreation/ nationalforeststore, under "Special Area Maps." The maps also are available at select outdoor recreation retail stores.

Pacific Crest Trail Association: www.pcta.org U.S. Forest Service: www.fs.usda.gov/pct

Cover Photo:

Websites:

Thousand Island Lake along the John Muir Trail portion of the PCT in California. Photo by Brad Goldpaint

OLYMPIC

NATIONAL FOREST

SIUSLAW

NATIONAL

ROGUE RIVER

SISKIYOU

NATIONAL

FOREST

Washington • 500 Miles



The PCT's northern terminus

This section begins at the Bridge of the Gods (elev. 180'), on the Columbia River and ends at Monument 78 on the Canadian border (elev. 4,240'). An additional seven miles were added beyond the border by the Canadian government to provide access to Highway 3 in British Columbia's Manning Provincial Park (elev. 3,800').

Starting with a lengthy climb out of the Columbia River Gorge, the trail eventually reaches the crest near the Indian Heaven Wilderness, a lake-filled land abounding with huckleberries. Next, it rounds the base of mammoth Mount Adams (elev. 12,276'). Just north lies the dramatically rugged Goat Rocks Wilderness and a traverse of the

Packwood Glacier. The trail crosses Highway 12 at White Pass before encountering dozens of lakes in the William O. Douglas Wilderness. Between

White Pass and Highway 410 at Chinook Pass, the trail skirts many lakes as it approaches the towering monarch of the Cascades, Mount Rainier (elev. 14,410'). From Chinook Pass, the trail has an easy, rapid run to Interstate 90 at Snoqualmie Pass. This stretch presents many

private land clearcuts that offer little cover from the often-present rain. The North Cascades offer many challenges. Here, the PCT climbs a deep canyon to a high mountain pass, only to descend another deep canyon and repeat the cycle. The trail traverses popular Alpine Lakes, Henry M. Jackson

and Glacier Peak wildernesses before entering the Lake Chelan National Recreation Area, North Cascades National Park and Pasayten Wilderness. The prime attraction is Glacier Peak, and the rugged route around it offers a memorable experience to trail users. Not only is the North Cascades Range rugged, it is the wettest along the route, lying in a storm track most of the year. This precipitation has produced about 750 perennial snowfields and small glaciers, which collectively account for about half the snowfield area in the lower 48 states.

The Washington section of the trail has several high passes and ridges. Lakeview Ridge (elev. 7,126') is the highest and is located only eight miles before the Canadian border. A number of Alaskan and Canadian plants, including Alaska cedar and grand fir, are found in Washington. When visiting this section in September, visitors will be treated to brightly colored patches of western larch, whose deciduous needles turn bright yellow providing a colorful conclusion to the end of a thru-hike.



Chikamin Ridge near Snoqualmie Pass



Goat Rocks Wilderness

Oregon • 458 Miles

BRITISH

BAKER-

NATIONAL

Goat Rocks

INDIAN

RESERVATION

GIFFORD

PINCHOT

NATIONAL

WILLAMETTE

NATIONAL

FOREST

UMPQUA NATIONAL

ROGUE RIVER-SISKIYOU

MENDOCINO

NATIONAL

San Francisco

T

SERVATION

Mount Jefferson

NATIONAL

FREMONT-

WINEMA

FORESTS

MODOC

NATIONAL

FOREST

LASSEN

NATIONAL

FOREST

PLUMAS NATIONAL

FOREST

TAHOE

NATIONAL

ELDORADO

STANISLAUS

NATIONAL

LASSEN VOLCANIC NATIONAL PARK

FOREST

OI

OKANOGAN-

WENATCHEE

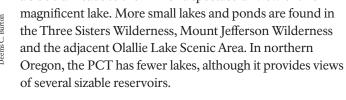
NATIONAL

FOREST

0

From near Siskiyou Summit (elev. 4,310') in southern Oregon to the Washington border, this section is both the shortest and the easiest to hike or ride. Oregon's Cascade Range is a subdued volcanic landscape, with a gentle crest that is fairly constant in elevation. The highest point in Oregon is an unnamed saddle (elev. 7,560') north of Mount Thielsen. Other volcanoes, including Mount McLoughlin, Mount Mazama (Crater Lake), Diamond Peak, the Three Sisters, Mount Washington, Three Fingered Jack, Mount Jefferson and Mount Hood, punctuate the skyline. The only major elevation change in Oregon is the 3,160 foot drop into the Columbia River Gorge crossing Interstate 84 and the Columbia River on the Bridge of the Gods (elev. 180').

Like the prominent volcanoes, many lakes in this section lure travelers onward. There are many opportunities to visit lakes in the Sky Lakes and Diamond Peak Wildernesses. The trail traverses Crater Lake National Park, where a side trail leads to the rim for a spectacular view of this



The chief attraction for this stretch is glacier-robed Mount Hood (elev. 11,239'), Oregon's largest and most active volcano. Heavy precipitation in this section produces dense, shady forests dominated by Douglas, silver and noble fir at lower elevations and subalpine fir nearer treeline. Plants include pinedrops, prince's pine and Oregon grape in the forested habitat. Pasque flower and fireweed frequent open spaces. Animals include mice, squirrels, beaver, fox, deer and elk. Songbirds pursue insects, while nutcrackers gorge themselves on pine seeds and grouse forage on the ground.



The lava fields of Brown Mountain with Mount McLoughlin



Bear Grass (Xerophyllum tenax)

Northern California · 409 Miles


Tunnel Falls on the popular Eagle Creek side-trail

North of Donner Summit (elev. 7,989'), old volcanic flows and sediments bury most of the ancient bedrock of the Sierra Nevada crest. Beyond the North Fork of the Feather River, the Sierra Nevada yields to the southern Cascade Range. Rich in nutrients, the volcanic soils here are at the optimal elevation to receive sufficient rainfall to produce lush forests. Other plants include lupine, paintbrush, larkspur, columbine, gooseberry and manzanita. Animals include raccoon, marten, mink, badger, fox, bobcat and the ever-present deer and black bear. In the fall, skies are often filled with migrating birds on their journey south along the Pacific Flyway. The PCT traverses Lassen Volcanic National Park and crosses Highway 89 midway through the southern Cascade Range. Nearby is Mount Lassen at elevation 10,457 feet.



Burney Falls

North of the park, the PCT follows the extremely dry Hat Creek Rim toward majestic Mount Shasta, which dominates the skyline. The PCT turns west toward greener lands and drops to cross the Sacramento River (elev. 2,130') at Interstate 5. It then enters Castle Crags State Park and the Trinity Alps Wilderness. The trail reaches 7,600 feet in the mountains connecting the inland Cascade Range with the coastal ranges, winding north through the Marble Mountain Wilderness before descending to the Klamath River (elev. 1,370'). It climbs again to the crest of the Siskiyou Mountains and traverses east, entering Oregon near this section's end at Interstate 5 near Siskiyou Summit (elev. 4,310').



Central California. 586 Miles

less HUMBOLDT

SIERRA

NATIONAL

FOREST

AL NATIONAL

SEQUOIA

NATIONAL

TOIYABE NATIONAL

FOREST

Starting from this section's lowest point at Walker Pass (elev. 5,246'), the trail enters a roadless and scenic area, hugging the relatively dry crest through the Chimney Peak Wilderness before reaching the South Fork of the Kern River near Kennedy Meadows. The route alternates between expansive meadows and conifer forests,

and then embarks on a 3,300-foot ascent to Cottonwood Pass. To the north is the majestic, glaciated High Sierra. The glaciers formed shallow basins that filled with

water to create thousands of lakes and tarns. In Sequoia National Park, the popular John Muir Trail descends from nearby Mount Whitney (elev. 14,494') to join the PCT. The two trails merge and share the same path for most of the way to Highway 120 in Yosemite National Park's lush Tuolumne Meadows (elev. 8,690'). Along this stretch, the route repeatedly descends deep canyons only to ascend to high saddles. The PCT crosses eight named passes above 11,000 feet in this section, the first being Forester Pass (elev. 13,153'), the highest point on the entire trail.



Mule Ears (Wyethia ovata)

View of Mount Russell from Lower Crabtree Meadows

visitors' ears.

DEATH

VALLEY

Chimney Peak

Owens Peak

San Gabriel

IATIONAL

SAN

BERNARDINO

FOREST

CLEVELAND

NATIONAL (79)

NATIONAL

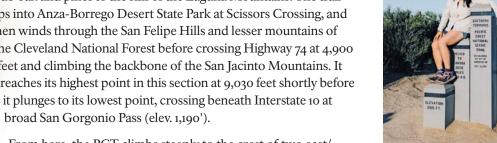
After crossing Highway 108 at Sonora Pass (elev. 9,620'), the trail begins a generally subalpine, relatively level traverse that stays close to the Sierra crest until this section ends at Interstate 80 (elev. 7,200'). Volcanic rock formations can be found north of Yosemite, with increasing frequency from Sonora Pass to Echo Summit at Highway 50, and again near this section's end, north of the Granite Chief Wilderness.

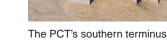
Plants in this section include corn lily, snow plant, red fir, Jeffrey and ponderosa pine at lower levels; and mule ears, mountain hemlock and weather-twisted white bark pines near treeline. Animals include marmot, coyote, deer and black bear. Mountain chickadee, junco, Steller's jay, Clark's nutcracker and red-tailed hawks serenade

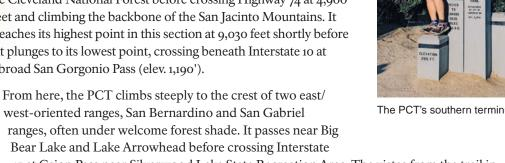
Southern California . 697 Miles

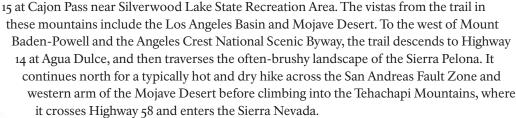
The PCT begins on a low hill near Campo (elev. 2,915'), a small town near the Mexican border. It then passes through Lake Morena County Park, tunnels beneath Interstate 8, and climbs through chaparral, scrub oak and pines to the rim of the Laguna Mountains. The trail dips into Anza-Borrego Desert State Park at Scissors Crossing, and then winds through the San Felipe Hills and lesser mountains of the Cleveland National Forest before crossing Highway 74 at 4,900 feet and climbing the backbone of the San Jacinto Mountains. It reaches its highest point in this section at 9,030 feet shortly before

NATIONAL



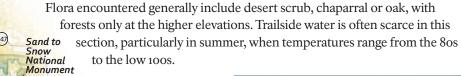







The southern California section ends where the trail crosses Highway 178 at Walker Pass (elev. 5,246'). The mountains of this section are bounded by faults that have been active in recent geologic time. Animals in this section include lizards, rodents, snakes, coyotes and cougars. Hummingbirds can be seen darting about, gathering nectar.

forests only at the higher elevations. Trailside water is often scarce in this



O



Joshua Tree (Yucca breviflora) near Walker Pass



LOS PADRES

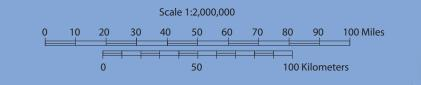
NATIONAL

 Palm Springs -South Coast Field Office 4 Bakersfield Field Office 2 El Centro Field Office 6 Alturas Field Office Ridgecrest Field Office 6 Ashland Resource Area/



Tribal Lands State or Provincial Park*

County/Municipal Areas* Other Designated Area* *These areas are shown on this map only if they fall on, or are close to, the PCT.





CHANNEL ISLANDS