


FNST Trail Classes 1-5

Trail Classes are general categories reflecting development scale, arranged along a continuum with no hard and fast lines drawn between the classes.



Jackson Trail, Blackwater SF



Bradwell Bay, Apalachicola NF

Tread: Intermittent and indistinct




Santa Rosa Dunes

Constructed
Features: Minimal

to non-existent





Apalachicola NF

Juniper Wilderness, Ocala NF

Signs: Route identification signing limited to junctions. Route markers present when trail location is not evident.



Big Cypress Preserve

Juniper Wilderness, Ocala NF

Typical Environs:

Natural, unmodified setting with low to no human impact on the environment.

Typical Rec Experience: Requires advanced planning and a great degree of self sufficiency.



Bradwell Bay, Apalachicola NF



Tread: Continuous and discernible, but narrow.



Blackwater SF

Ocala NF

Constructed Features: Limited size, scale, and quantity



Yates Marsh



Apalachicola NF

Signs: Route identification signing limited to junctions. Route markers present when trail location is not evident.





Pine Log SF

Ocala NF

Typical Environs:

Natural appearing environment, essentially unmodified setting with nominal site controls or landscape alterations.

Typical Rec Experience:

Natural characteristics and recreation experience similar to Class 1 but more moderately challenging.



Suwannee



Constructed Features: Walls, steps, drainage, raised trail may be common and substantial



Osceola NF

Eglin

Signs: Route identification signing at junctions. Route markers as needed. Destination signing likely outside of wilderness.



Apalachicola NF

Cross Florida Greenway

Typical Environs: Seminatural environment with visible human impacts or manipulated landscapes.

Typical Rec Experience: Requires some preparation and self sufficiency. Users may find directional signing and interpretation of key local spots.



Apalachicola NF

Tread: Wide and relatively smooth, with few irregularities.







St Marks Wildlife Refuge

Constructed Features: Frequent and substantial. Trailside amenities may be present.



Rice Creek Conservation Area

Gulf Island National Seashore

Signs: Wide variety of signs likely present, informational signs likely, interpretive signs possible.



Gulf Island National Seashore

Apalachicola NF

Typical Environs: Seminatural environment which is culturally modified yet attractive.

Typical Rec Experience: Similar to

Class 3 but with more developed infrastructure

and access to services.



Palatka Lake Butler Rail Trail

Tread: Wide, firm, stable, and generally uniform. Commonly hardened with asphalt or other imported material.





Lake Okeechobee

Cross Seminole Trail

Constructed Features: Frequent or continuous; may include bridges, boardwalks, curbs, handrails, trailside amenities, and similar features.






St Marks Rail Trail

Palatka Lake Butler Rail Trail

Signs: Wide variety of signs present, information, and interpretive signs common.



Cross Seminole Trail



Typical Environs: Highly modified, potentially urban environments where vegetation is often planted and maintained.

Typical Rec Experience:
Requires little to no self sufficiency. Users can expect a high level of infrastructure and multiple uses.



St Marks Rail-Trail