


Two Island Lake



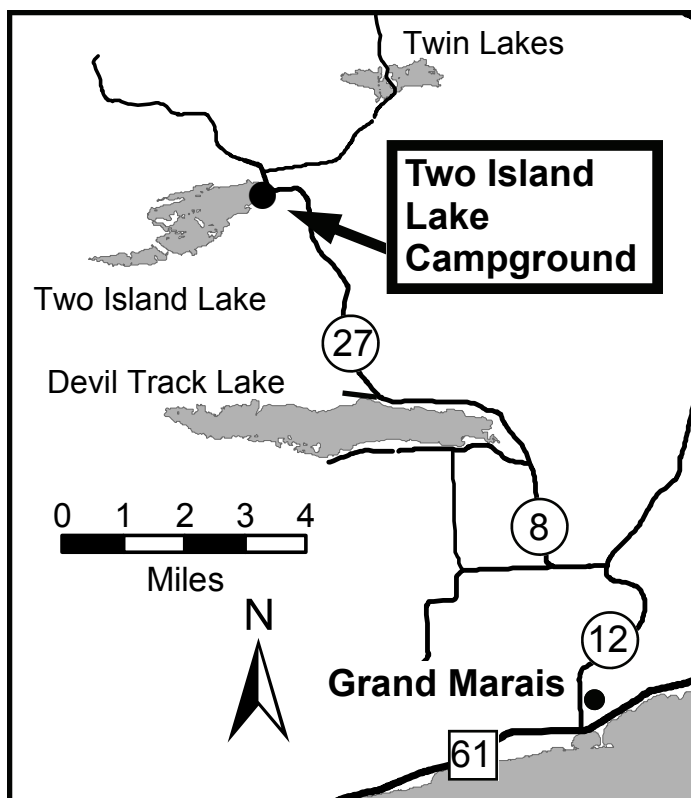
SUPERIOR NATIONAL FOREST

NORTH SHORE AREA

TOFTE & GRAND MARAIS, MN

Features

- 36 campsites, some RV accessible
- Handicapped accessible sites
- Picnic area
- Boat launch and parking
- Twin Lakes canoe route nearby
- Eagle Mountain trail nearby



Location

Two Island Lake Campground is about 15 mi northwest of Grand Marais.

- From MN 61 in Grand Marais, follow County Road 12 (Gunflint Trail) 3.7 mi north to Co. 8.
- Turn left and continue 6 mi to Co. 27.
- Turn right on 27 and continue 4 miles to the campground entrance.

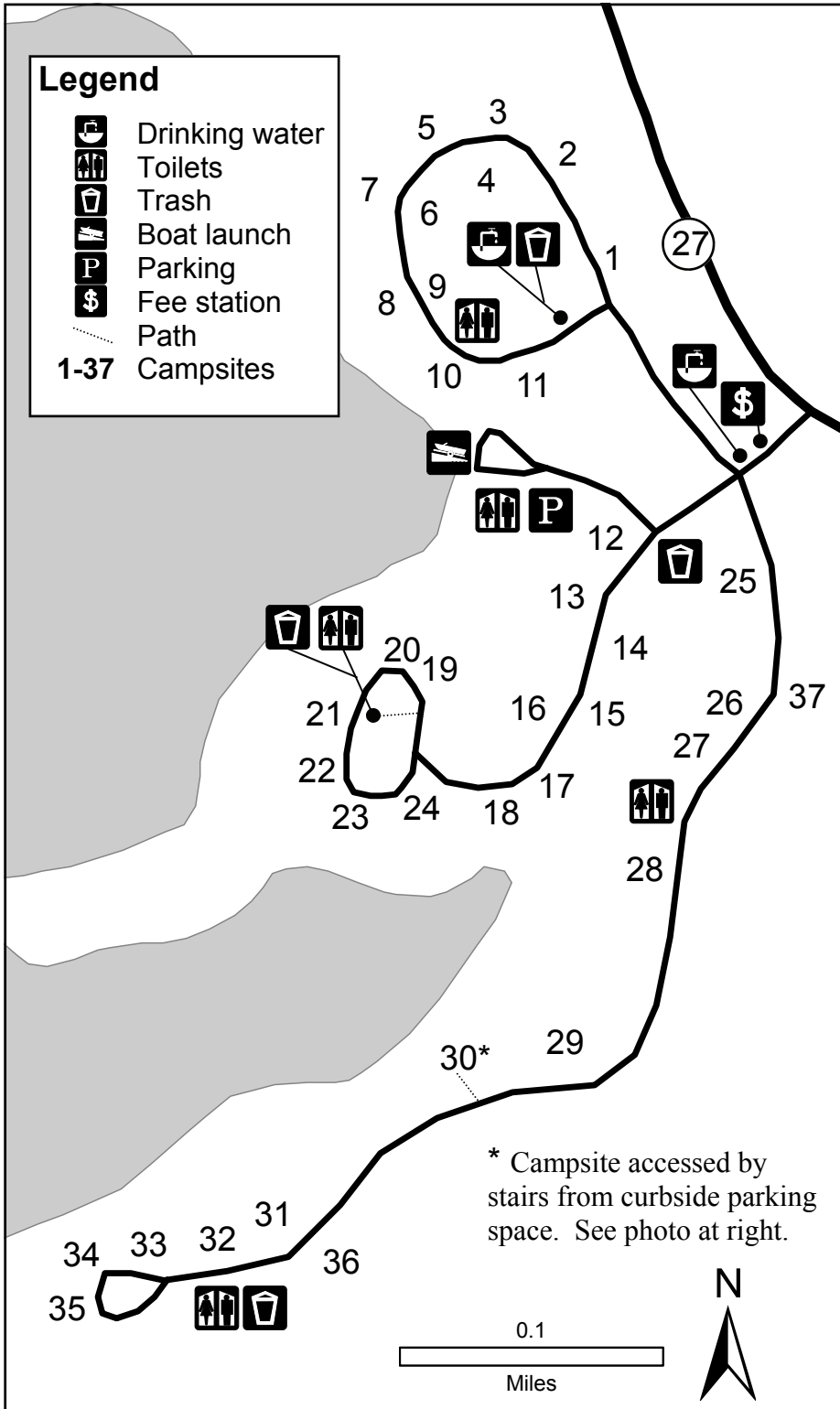
Superior National Forest - Two Island Lake

Description

Two Island Lake Campground is near Grand Marais, but off the beaten path. It offers the services of a fee campground with water, toilets, and trash containers, plus a boat ramp on a lake filled with walleye, smallmouth bass and northerns.

For an even more secluded camping or canoeing experience, the nearby Twin Lakes Canoe Route offers backcountry canoeing and campsites similar to those in the Boundary Waters Canoe Area Wilderness. See the Camping and Twin Lakes Canoe Route information sheets for more details.

The Eagle Mountain Hiking Trail is four miles to the west of Two Islands and provides a hike into the Boundary Waters Canoe Area Wilderness to the top of Minnesota's tallest peak, Eagle Mountain. A trail map with more information about travel in a wilderness area is available.



Gunflint Ranger District
2020 W Hwy 61
Grand Marais, MN 55604
218-387-1750

Need more information?

on the web at:
www.fs.usda.gov/superior

Tofte Ranger District
PO Box 2159
Tofte, MN 55615
218-663-8060



Printed on Recycled Paper

USDA is an equal opportunity provider and employer

