Water and Environment Journal. Print ISSN 1747-6585

A conceptual model of riparian forest restoration for natural flood management

Simon J. Dixon¹ D, David A. Sear² & Keith H. Nislow³

¹Birmingham Institute of Forest Research, School of Geography, Earth and Environmental Sciences, University of Birmingham, Birmingham, UK; ²Geography and Environment, University of Southampton, Southampton, UK; and ³USDA Forest Service Northern Research Station, UMASS, Amherst, Massachusetts.

Keywords

ecohydrology, forest, large wood, natural flood management, restoration

Correspondence

Simon J. Dixon, School of Geography, Earth and Environmental Sciences, Birmingham Institute of Forest Research, University of Birmingham, Birmingham, UK. Email: s.j.dixon@bham.ac.uk

doi:10.1111/wej.12425

Introduction

Recent advances in forest ecohydrology research have shown the multiple benefits of riparian forests and wood in rivers. Riparian forests influence forms and processes within the channel (Gregory et al., 1991; Gurnell et al., 2002; Montgomery et al., 2003); acting as a source of dead large wood, both to the floodplain surface leading to greater geomorphic complexity (Jeffries et al., 2003; Sear et al., 2010; Polvi and Wohl, 2013), and to the river channel where it enhances geomorphological and hydraulic heterogeneity (Piégay and Gurnell, 1997; Gurnell et al., 2002; Montgomery et al., 2003; Dixon, 2016). The greater complexity induced by wood in turn supports greater habitat diversity (Collins et al., 2002; Johnson et al., 2005), and thus can potentially support greater ecological abundance and diversity. Riparian forests can also reduce delivery of diffuse pollution through trapping of fine sediment runoff from agricultural land (Cooper et al., 1987; Daniels and Gilliam, 1996; Lowrance et al., 1997), storing sediment behind logjams (Davidson and Eaton, 2013; Wohl and Scott, 2017), remove nitrogen and phosphorous from runoff and subsurface flow (Peterjohn and Correll, 1984; Lowrance et al., 1997; Wang et al., 2012; Sutton-Grier et al., 2013), and enhance stream metabolism (Blaen et al., 2018). Forested floodplains are a source of particulate organic matter to the channel (Gurnell

Abstract

There is an increasing emphasis on using natural processes, including riparian forest restoration, to enhance the ecological, hydrological and geomorphological functioning of watercourses. However, we have insufficient knowledge on how the supply and retention of in-channel wood from riparian forest stands changes with age, with inferences typically based on data from terrestrial forests. This presents a challenge in estimating the efficacy and functional lifespan of restoration projects. In this paper, we use a riparian forest growth model to show there is a lag of up to 40–50 years between the start of forest growth and trees delivering wood to the channel that is large enough to resist fluvial transport, anchor logjams and so increase channel complexity and hydraulic resistance. Resource managers need to account for realistic timescales over which changes promoted by riparian woodland restoration will occur and may need to consider using interim engineered logjams as the forest develops.

et al., 2002), provide shade (Montgomery *et al.*, 2003), help regulate water temperature (Garner *et al.*, 2015; Garner *et al.*, 2017; Ouellet *et al.*, 2017; Dugdale *et al.*, 2018) increase bank stability through root reinforcement (Shields and Gray, 1992; Beechie *et al.*, 2006) and decrease the erosive power of the channel (Gregory *et al.*, 1985; Manga and Kirchner, 2000; Fisher *et al.*, 2010).

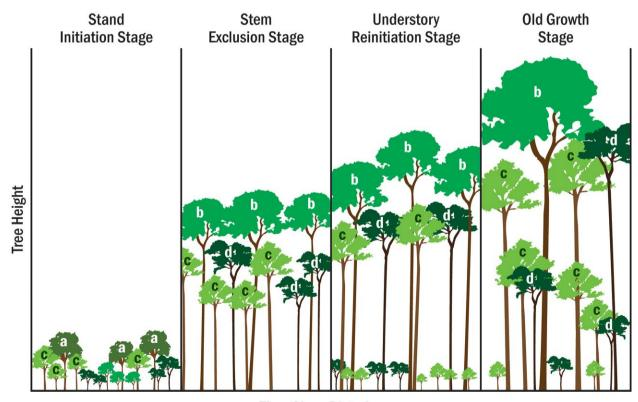
In a mature floodplain forest system trees act to drive a large wood cycle (Collins et al., 2012), whereby large wood from fallen trees alters in-channel process, either protecting areas of forest from erosion to allow riparian trees to reach greater size, or diverting flow to increase bank erosion and recruit more wood to the channel. Mature floodplain forests are therefore highly dynamic systems with the forest acting as an ecosystem engineer to alter the river environment (Collins et al., 2012; Gurnell, 2014). The increased geomorphological complexity of the channel and the floodplain surface has been shown to increase flood wave travel times (Ghavasieh et al., 2006; Thomas and Nisbet, 2007; Thomas and Nisbet, 2012), with a mature floodplain forest and abundance of logjams in the channel shown to be effective at reducing flood peak height at the catchment scale (Dixon et al., 2016).

As knowledge of the benefits of mature floodplain forests has increased, policy and practice both in the United States and Europe has turned towards encouraging

S. J. Dixon et al.

riparian forest restoration and protecting riparian forests; initially for ecological reasons (Naiman and Décamps, 1997; Broadmeadow and Nisbet, 2004; Nislow, 2005), and at relatively small scales (Nislow, 2010), but more recently as a component in natural flood risk management, or 'working with natural processes' (Defra, 2007; Lane, 2017; Mondal and Patel, 2018; Nilsson *et al.*, 2018), and advocated at entire catchment scales.

Regardless of the spatial scale, or management objective, in order to use floodplain forests to deliver societal or ecosystem benefits resource managers need to be able to understand and predict their influence on processes over time. In natural flood management (NFM) projects, flood risk managers are raising questions about how to specify or estimate the changing performance of introduced wood structures and newly planted riparian woodland. We, therefore, need to understand the timescales over which a new stand of floodplain forest trees develops and matures, and how the maturity of the stand is linked to production of large wood and thus in-channel processes. The complexity of forest ecosystems makes it challenging to develop conceptual models of forest growth (Botkin et al., 1972), which is particularly the case in riparian forests (Robertson and Augspurger, 1999; Warren *et al.*, 2016). It is not possible to uncritically apply knowledge of upland terrestrial forest plots to riparian forests, as riparian plots are subject to allogenic disturbances from the fluvial system. Site specific erosion and deposition as well as lateral channel migration lead to destruction of land as well as creation of new emergent land surfaces (Naiman and Décamps, 1997) and areas for seedling colonisation (Van Pelt et al., 2006). In the presence of active erosion there can be chronic stress reducing riparian vegetation community structure at the eroding edge leading to the possibility of retrogression where succession is not unidirectional towards an increasingly mature vegetation community, but can move back towards earlier, less complex communities (Décamps et al., 1988; Kupfer and Malanson, 1993). Furthermore, the establishment of stable logjams has been linked to the presence of large key pieces (Montgomery et al., 2003), which can only be delivered by trees of a sufficient size and maturity,



Time Since Disturbance

Fig. 1. Four stages of forest development on a 'bare earth' site, e.g. following a disturbance. In stand initiation stage all tree species (a-d) establish soon after disturbance. However, during the development of the riparian forest the dominant tree species will change over time as stem numbers decrease and vertical stratification of species occurs (After Naiman *et al.*, 1998).

hence in-stream wood function is likely to increase later in stand development (Keeton *et al.et al.*, 2007). However, logjam structures are complex accumulations of a range of wood sizes, anchored by large pieces but packed with smaller branches, twigs and leaves that create seasonal and inter-annual variability in hydraulic performance (Kitts, 2010; Millington and Sear, 2007). Given the complex interplay between the riparian forest and the channel processes, it is likely that the scale and type of processes occurring in forested river channels will change with different stages of maturity in the floodplain forest.

Naiman et al. (1998) proposed a conceptual model of riparian forest succession on bare earth (Fig. 1) with four stages of development. Following initial establishment there is a second phase of stem exclusion where all growing space is occupied and species or specimens with a competitive advantage can expand into space occupied by other specimens, out competing and eliminating them. New plant colonisation is mostly excluded and vertical sorting and stratification occurs. In the third phase, an understory develops through the establishment of shade tolerant species and gap phase regeneration following mortality of large trees leading to multiple canopy levels. In the final stage, there is an old growth assemblage where mortality opens up gaps in the canopy as an autogenic regeneration process (Naiman et al., 1998). Growth rates and time between stages will vary with species composition, disturbance regime and sites. This approach has been further developed to consider how nutrient retention (Valett et al., 2002) and light availability (Warren et al., 2016) changes for different successional stages. As riparian forests age, wood is likely to play a greater role in the aquatic environment (Kasprak et al., 2012) and studies have found correlations between in-stream large wood loadings and the age of the dominant canopy trees (Hedman et al., 1996; Meleason et al., 2003; Cordova et al., 2007; Warren et al., 2009; Brooks et al., 2012). The mechanistic model of Meleason et al. (2003) for managed riparian forests in the US Pacific North-West found there was a lag of around 50 years before wood beings to accumulate in the channel, with a slowdown in accumulation rates from around 250 years onwards and maximum wood volumes achieved at 525 years. Empirical models (e.g. Warren et al., 2009) show that wood inputs and wood loading increase with stand age, however, there is a need to established whether these trends are linear, or whether loadings move through different phases in association with different successional stages. Therefore, there is a need for a new conceptual model of floodplain forest development which specifically links changes in the maturity of the forest stand with associated changes in the scale and type of influences by in-channel large wood and logiams.

The objectives of this study are to use a numerical model with forest growth and deadwood components to explore how riparian forest growth is linked to loadings of in-channel wood and to expand upon the conceptual model of a riparian forest proposed by Naiman *et al.* (1998) to include logjam development and compare to empirical findings on wood loading and stand age (Warren *et al.*, 2009). The specific aims of this study are to; (i) determine whether in-channel wood loads increase linearly with forest age, (ii) determine if riparian forest species composition affects the successional stages of forest development management objective such as provision of NFM benefits could expect to be realised.

Methods

In order to derive predictions of in-stream large wood loads and the complexity of floodplain surfaces over time following a programme of riparian forest regeneration, a numerical modelling approach was adopted to simulate forest growth and succession. Numerical models of riparian forest growth are comparatively rare worldwide and none exist for a UK context, therefore a numerical model for the North-Eastern United States (NE-CWD, Nislow, 2010) was used, which incorporates growth, dead wood and riparian dynamics of both broadleaf and conifer species (Lester et al., 2003). The use of numerical models is well established to predict upland forest plot growth and harvest yields (e.g. Botkin et al., 1972; Phipps, 1979; Randle, 2000; Busing and Solomon, 2004; Huber et al., 2013; Mikac et al., 2013), as well as forest succession (Shugart and West, 1977; Pearlstine et al., 1985). However, comprehensive studies of riparian forest growth are few, although conceptual models of riparian forest succession have been proposed (Fonda, 1974; Hawk and Zobel, 1974; Pabst and Spies, 1999; Nierenberg and Hibbs, 2000) and numerical models developed (Phipps, 1979; Décamps et al., 1988; Hanson et al., 1990; Nuttle and Haefner, 2007). Despite challenges in modelling complex riparian areas it is established that where appropriate old growth reference conditions do not exist, vegetation simulation models can be useful in understanding riparian forest dynamics (Kasprak et al., 2012).

Model description

The upland and riparian Northeastern Coarse Woody Debris (NE-CWD) model was developed between the United States Department of Agriculture (USDA) Forest Service Northern Research station and the University of Massachusetts, Amherst, based upon a stem growth model NE-TWIGS, created by Hilt and Teck (1989). NE-CWD (Lester *et al.*, 2003) incorporates live tree dynamics such as seedling regeneration, ingrowth (the growth of trees into the smallest measured size fraction in the model) and tree growth, and death at the individual tree/subject level. Dead wood dynamics (snag fall rates, log breakage and decomposition) are incorporated to predict residence times of dead wood. In addition to live and dead wood dynamics the model also incorporates riparian dynamics with the input of riparian logs through bank erosion and the transport of in-stream large wood by river flow.

Functions for ingrowth, diameter growth and mortality are derived from NE-TWIGS (Hilt and Teck, 1989). Snag fall rates are based on forest inventory data from Massachusetts, Maine and New England and snag fall angles and log breakage rates are based on data from Bragg et al. (2000). Bank erosion functions are based on data from Idaho (Meleason, 2001 in Lester et al., 2003), decomposition and decay rates were derived from values cited in the literature for the Northeastern United States and are specified at the species level (Lester et al., 2003). A full model description is included in Lester et al., (2003). In previous applications of NE-CWD, in-stream wood loads were shown to be much higher than those found in natural managed forest streams, with highest accumulation rates found for 100-150 years after stand initiation (Nislow, 2010). However, the disparity between modelled and managed loads was explained in terms of the legacy of previous deforestation and forest management which have exerted a strong long-term influence on the structure and function of ecosystems (Jones et al., 1999; Bragg, 2000; Nislow, 2010).

Modelling approach

The modelling approach used herein is explicitly an exploratory or heuristic modelling exercise. The objective is not to model a specific forest, or to deliver quantitative predictions; instead we used the model with generalised parameters in order to understand the broad relationship between forest age and in-stream wood loadings and how these vary for different forest compositions. The results of the model are therefore not treated as predictive or quantitative, and are analysed based on relative differences within and between modelling scenarios in order to understand how the trajectory of instream wood loadings change with floodplain forest development.

Ingrowth functions within NE-CWD are derived from an earlier growth model called NE-TWIGS, this is based on data from the USDA Forest Inventory and Analysis program for the 20 states in the Northeastern United States. This region is characterised by a cool-moist-temperate climate, with acidic, nutrient poor forest soils (Shifley *et al.*, 2012).

Within this region, forests cover 42% of the total land area, with around 70% of the forests between 40 and 100 years old (Shifley et al., 2012), with the most common forest types being Oak-Hickory and Maple-Beech-Birch forests which occupy 35 and 29% of forest cover, respectively (Smith et al., 2009). The dynamics for snag fall, bank erosion and log breakage in NE-CWD are based on a wide variety of studies and are assumed to be fundamental processes which are not dependent on climatic variables (Liu and Malanson, 1992). Variations in soil type, temperature, climate and elevation will lead to variations in tree growth and mortality between regions (Liu and Malanson, 1992). However, it is important to note there is a great deal of variation in live tree growth rates, deadwood accumulation (Hély et al., 2000; Christensen et al., 2005; Lombardi et al., 2011) and decay rates (Boddy and Swift, 1983), at both an inter-continental but also intra-regional, and even intra-basin level (Hough-Snee et al., 2016). Therefore, results of any forest growth modelling exercise which are not explicitly calibrated to a given stand should not be treated as explicit quantitative predictions; rather they should be used to inform management on the trajectory and magnitude of likely forest growth.

Model set up

A Monte Carlo approach is used with 100 replicates of the initial model set up run and averaged. Live trees, deadwood and snags are reported on a per unit area basis for the floodplain components, and on a per reach length basis for in-channel components. Model timestep is yearly and output is written for every 5 years of model simulation for a total model simulation time of 200 years. Windstorm and harvesting options are disabled, and decay of both logs and snags results in their removal from the simulation when their density is below 1.6 kg/m³.

Tree composition

Four modelling scenarios for different forest composition were run; (i) mixed beech, birch, oak and pine ('mixed'), (ii) mixed beech, birch and oak ('deciduous'), (iii) pine monoculture ('conifer'), and (iv) beech monoculture ('beech'). The first two forest types characterise valleybottom forest composition in temperate lowland rivers in both the north-eastern United States and Europe (Peterken and Hughes, 1995), the second two represent commercial plantations and mixed forest cover, respectively.

Plot parameters

The plot area is 4000 m^2 with distance from the stream edge to the edge of the plot, perpendicular to the

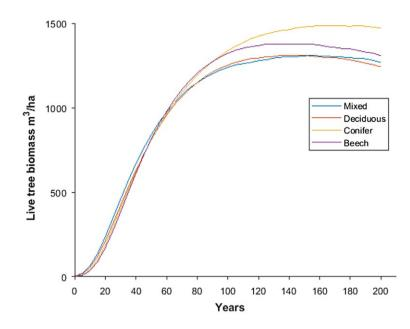


Fig. 2. Accumulation of live tree biomass over time for the four different forest composition scenarios. Values shown are means of 100 Monte Carlo simulations.

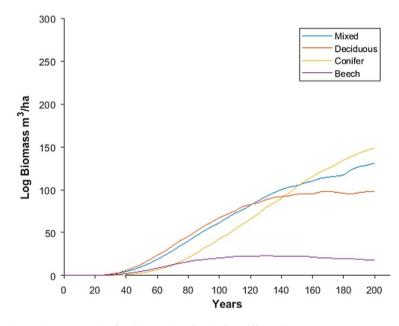


Fig. 3. Accumulation of dead wood biomass on the floodplain as logs for the four different forest composition scenarios. Note this figure excludes standing/rooted dead wood. Values shown are means of 100 Monte Carlo simulations.

channel set at a minimum of 30 m, at which distance the in-channel biomass is independent of plot dimensions. Plot slope angle is set to 0.260° and channel width is set at 4.3 m. These values correspond to typical lowland second and third order head water streams in the United Kingdom for which existing field data on stream characteristics, logjam and dead wood dynamics and abundance are available (e.g. Gregory *et al.*, 1985; Gurnell *et al.*, 1995; Gurnell and Sweet, 1998; Jeffries *et al.*, 2003; Dixon and Sear, 2014; Dixon, 2016). The initial model set up includes a single tree in the smallest diameter class for each species, and otherwise the plot is bare earth.

Results and discussion

All model runs show a number of similarities in forest composition relative to stand age and a similar pattern

of forest development over time (Figs. 2-4). The initial phase of development shows a rapid increase in total forest biomass over the first 80 years of forest growth, with biomass at, or asymptotically approaching, a maximum value at around 100 years. All model runs approach an equilibrium state at around 200 years where successful ingrowth of new trees is dependent on gap phase regeneration following the death of larger specimens (Fig. 2). However, overall live biomass shows a slight decline over the final 100 years of the three scenarios including deciduous trees. Initially, (prior to ~25 years) there is negligible deadwood biomass either on the floodplain or in-stream (Figs. 3 and 4). In the mature phase of the model (>100 years) all scenarios are at, or are asymptotically approaching, a maximum dead wood biomass value, although this maximum value varies between forest types. The total dead wood biomass values (Fig. 3) partly constrain the loadings of dead wood to the channel, with the difference between the total (Fig. 3) and in-channel (Fig. 4) dead wood values representing wood removed through fluvial transport plus an additional bank erosion input delivered to the channel. The model removes all in-channel wood less than 30 cm diameter: the remaining in-channel deadwood is therefore the stable fraction of wood delivered the channel and is a proxy for pieces of

wood which can act as key pieces to anchor logiam formation. It is probable that some, if not all, transported in-stream wood will be trapped and deposited within the catchment (e.g. Braudrick et al., 1997; Gurnell et al., 2002; Bocchiola et al., 2008; Dixon and Sear, 2014), as stable large wood and logjams have been shown to be effective trapping locations for mobile wood in the channel (Davidson et al., 2015), furthermore, it is probable that some longer pieces less than 30 cm in diameter would also remain stable. Although these values will be an underestimate of total in-stream dead wood biomass it is a useful measure of the likely relative abundance of logiam features in small and medium-sized forest streams (Gurnell et al., 2002), furthermore total and average instream wood volumes have been shown to be heavily dependent on the largest pieces of wood (e.g. Meleason et al., 2007). Values for in-channel deadwood in Fig. 4 show some temporal fluctuation due to the influence of large pieces of wood within a relatively small plot size, as well as biomass being represented by density, which varies with decay stage of dead wood. The values for total dead wood biomass illustrate the differences between tree species, with forest scenarios, including conifers producing a greater volume of dead wood compared to mixed deciduous stands, with beech stands producing

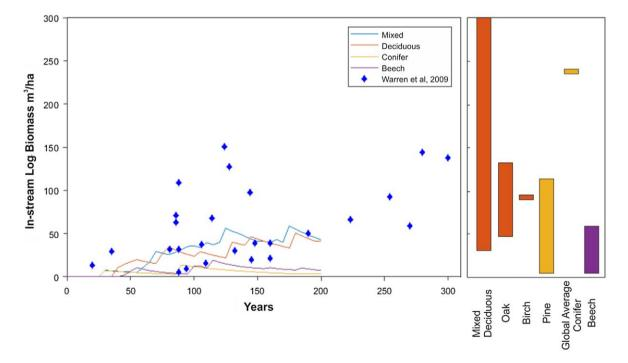


Fig. 4. Accumulation of in-stream dead wood biomass as logs for the four different forest composition scenarios. Values shown are means of 100 Monte Carlo simulations. Fluctuations relate to the relatively small plot size and thus influence of individual very large logs on totals. Field data for in-stream wood loads against estimated forest age from Warren *et al.* (2009) are plotted on the graph for comparison. Literature values for in-stream deadwood are shown as ranges on the right (Sacket, 1979; Lambert *et al.*, 1980; Franklin *et al.*, 1981; Toews and Moore, 1982; Huff, 1984; Swanson *et al.*, 1984; Harmon *et al.*, 1986; Hogan., 1987; Keller *et al.*, 1995; Richmond and Fauseh, 1995; Hedman *et al.*, 1996; Collins *et al.*, 2002; Gurnell *et al.*, 2002; Warren *et al.*, 2009; Wohl and Jaeger, 2009; Dixon, 2013; see Table 1, Supplemental information for full details of literature values).

comparatively little dead wood (Fig. 3). However, conifers produce dead wood of relatively small size fractions which is largely removed from the channel through fluvial transport, resulting in low levels of in-channel dead wood for conifer stands compared to mixed and mixed deciduous stands (Fig. 4). Validation of riparian forest model output is problematic because there are relatively few studies reporting in-stream deadwood biomass in the context of forest stand age, or in comparison with live tree biomass for unmanaged forests unconfounded by historic management, or older 'carry over' wood from prior stands (see Table S1 in supplemental information). Even in the absence of field validation, forest modelling of processes, directionality and composition are still recognised as heuristically useful (Hanson et al., 1990). In order to constrain the magnitude of natural in-stream wood loadings values from the literature are plotted on Fig. 4 as bars showing reported data ranges, these show values are of the same order of magnitude, with NE-CWD values likely underestimating total natural loadings as discussed above. Warren et al. (2009) compared in-stream wood volumes and stand age in 28 streams in the Northeastern United States. Their results are plotted on Fig. 4 and demonstrate that measured volumes are broadly comparable to those predicted by the model.

The behaviour of the mixed and mixed deciduous stands is broadly similar in terms of live tree growth rates and dead wood accumulation both on the floodplain and in the channel. Beech stands produce much lower volumes of dead wood (Fig. 3) and are thus characterised by low accumulation of logs on the floodplain and in the channel. However, although the values differ, the broad trajectory of riparian forest development is similar to the mixed stands. Conifer (*Pinus Sp.*) stands differ as they produce abundant dead wood on the floodplain as logs, but little in-stream dead wood; this is due to the logs being relatively small diameter which are readily removed through fluvial transport. Within the NE-CWD model for the combination of slope and channel size only deadwood in excess of ~30 cm diameter will remain immobile, and the majority of conifer dead wood produced by the model is smaller than this.

The complexity of forest ecosystems makes it difficult to develop conceptual models of forest growth (Botkin et al., 1972), and this is especially true for riparian forests with additional allogenic disturbances (Hanson et al., 1990; Warren et al., 2016). The conceptual model proposed in Fig. 5 shares similarities with observed riparian forest growth in other environments (e.g. Nanson and Beach, 1977; Naiman et al., 1998; Van Pelt et al., 2006), as well as other modelled results (Meleason et al., 2003); and the model expands on the theories put forward by Naiman et al. (1998) (Fig. 1) to explicitly include deadwood and the fluvial environment into a model of riparian forest succession. Notably, Van Pelt et al. (2006) described a 300-year vegetation chronosequence for mixed riparian forests of the Pacific North West where deadwood was observed to be absent in young forests, as trees are not of a sufficient size to generate significant logs, with large logs not appearing until well into the second century post establishment (Van Pelt et al., 2006), with similar observations made by Cordova et al. (2007) for young forests in the US Midwest.

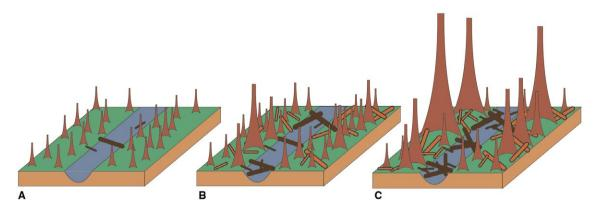


Fig. 5. Conceptual model of broadleaf riparian forest succession following forest restoration to a bare earth site. (a, 25 years) – an even-aged cohort of trees grows up in the first few decades post-restoration, there is little competitive pressure, almost no large deadwood and in-stream deadwood is restricted to background levels representing wood transported in from upstream. (b, 50 years) – The forest reaches a maximum number of live tree specimens, at this point competition is increasing and beginning to limit seedling ingrowth, biomass for deadwood and in-stream deadwood is starting to rise. (c, 100 years) – mature forest, live tree biomass is at equilibrium and is at its maximum value, although the number of trees has declined from the peak values seen in b, forest biomass composition is dominated by fewer, larger trees. Seedling in-growth is very limited and restricted to gap-phase regeneration upon the death of larger trees. Deadwood biomass both on the floodplain and in the river channel is at, or asymptotically approaching, maximum values.

Management implications

The model results in Figs 2-4 and resulting conceptual model (Fig. 5) suggest that the ecohydrological and geomorphological functioning of riparian forests are nonlinear. This agrees with previous studies on the relationship between riparian forest age and function (Gregory et al., 2003; Keeton et al., 2007; Warren et al., 2009; Lorimer and Halpin, 2014; Reilly and Spies, 2015; Warren et al., 2016). The role of floodplain forests in NFM would likely be minimal until the second phase of the conceptual model (Fig. 5) when the floodplain forest structure begins to be become more complex and dead wood delivered to the channel begins to reach sizes that are stable, which the numerical model suggests would be 25-40 years after stand establishment. Maximum effects on attenuating flood travel wave time would not be achieved until the final phase of the conceptual model which the numerical model suggests could take more than 100 years poststand establishment (Dixon et al., 2016).

The results of the modelling show that differences in forest composition partly control the timing and quantity of deadwood in the river network. Mixed deciduous wood-land delivers the highest levels of floodplain deadwood biomass, as well as the highest levels of large, stable in-channel deadwood pieces, compared to conifer or beech woodlands (Figs 2–4). Therefore, in order to maximise the ecosystem service benefit of in-channel wood resource managers should focus on establishment of mixed deciduous us riparian woodland.

It is important to note that the modelling does not include grazing, harvesting or other human intervention in forest growth. Previous modelling studies have shown that harvesting reduces the rates of delivery of deadwood to forested streams, attributed to reduced competition and thus mortality rates (Laser, 2007). Conversely, other studies have shown in-stream wood to be elevated by older 'carry over' wood from stand replacing disturbances in the study area (e.g. Hedman et al., 1996). Additional management or pressures on forest stands are likely to reduce the delivery of deadwood to the channel and thus resource managers need to consider the implications for on-going management. Managers may need to plan to monitor and intervene in restoration or NFM schemes to ensure objectives for biodiversity, wood accumulation and natural capital are met.

Even given uncertainties in precise growth rates and timings of forests reaching specific phases of development in the model there is a clear lag between the establishment of a new forest stand and the accumulation of stable pieces of large wood in the channel (Fig. 4). This lag time varies with different forest compositions, but is at least 20–40 years, with peak in-channel large

wood values not reached until around 100 years; this broadly agrees with other work showing in-stream wood loads are low for young riparian forest stands (Cordova et al., 2007) and reach a maximum in the later stages of succession (Richmond and Fauseh, 1995; Hedman et al., 1996; Gregory et al., 2003; Meleason et al., 2003; Keeton et al., 2007; Warren et al., 2009). It will therefore be important for resource managers to communicate with stakeholders to manage expectations for the delivery of benefits from restoration or NFM schemes. One possibility to bridge the gap between forest establishment and delivery of stable in-channel wood is to use engineered structures, such as engineered logjams, to provide some of the benefits of natural logiam structures in the interim period before the forest is able to provide a steady supply of deadwood to the channel (e.g. Bouwes et al., 2016). However, it will also be important to recognise that the increased connectivity between the channel and floodplain promoted by such structures may in turn influence the development of the forest stand.

The quantitative results of the modelling are uncertain, particularly once we move beyond 50-75 years of forest growth, this is because there are fewer studies in the literature reporting values for dead wood related to precise forest age for older, forests without the influence of management, and relatively few studies reporting inchannel deadwood values related to forest age for riparian forest stands. However, the results of the exploratory modelling are still useful for guiding resource managers even the absence of comprehensive validation. Results indicate important differences between forest types, and establish estimates of timescales and magnitude of deadwood accumulation. Riparian forest growth models need improvement, both in terms of the representation of different processes and impacts, such as grazing and pathogens, as well as the mechanisms of fluvial transport of large wood. There is a need for much more data on the growth of riparian forest stands of different compositions and ages and their relationship to in-channel large wood loadings and logjam formation, particularly for stands without a legacy of management, or 'carry over' wood, in order to establish data sets for model calibration and validation

Conclusion

(1) Results from exploratory numerical modelling of riparian forest growth show that there is a lag of 20–40 years between the establishment of a new forest stand and the delivery of stable in-channel deadwood. This means resource managers need to be aware that Natural Capital benefits, including NFM are unlikely to be realised during this initial phase of forest growth without additional management intervention, for example, using engineered logjams.

(2) There are differences in deadwood biomass, both on the floodplain and in the channel for different forest compositions. Mixed deciduous, and mixed deciduous/ conifer stands deliver higher volumes of deadwood biomass compared to beech or conifer stands. Therefore, to maximise deadwood delivery to the channel, and large, potential stable pieces of deadwood, resource managers should focus on locally appropriate mixed deciduous woodland species.

(3) Model results suggest it will take in excess of 100 years after establishment of a new riparian forest stand before the forest reaches sufficient maturity to provide maximum benefits for NFM through development of a complex floodplain surface and abundant in-channel deadwood. Resource managers will, therefore, need to work with stakeholders to manage expectations as well as consider intervention initiatives to ensure that biodiversity and flood management aims are met.

(4). Finally, this paper highlights the need for (a) improved evidence to link stand composition and age with hydromorphologically relevant measures of wood loading and size, and (b) development of modelling tools suited to emerging requirements to forecast the hydromorphological benefits of working with natural processes such as riparian and floodplain forests.

ACKNOWLEDGEMENTS

The authors would like the thank Dana Warren and an anonymous reviewer for their helpful comments on the manuscript and the editor and guest editor of the journal for their guidance. Additionally, the authors would like to thank the USDA Northern Research station for providing the NE-CWD model and instruction manual. Modelling scenarios reported in this paper were developed and conducted as part of an UK Environment Agency funded PhD studentship awarded to SJD.

To submit a comment on this article please go to http:// mc.manuscriptcentral.com/wej. For further information please see the Author Guidelines at wileyonlinelibrary.com

References

- Beechie, T.J., Liermann, M., Pollock, M.M., Baker, S. and Davies, J. (2006) Channel pattern and river-floodplain dynamics in forested mountain river systems. *Geomorphology*, **78**(1–2), 124–141.
- Blaen, P.J., Kurz, M.J., Drummond, J.D., Knapp, J.L.A., Mendoza-Lera, C., Schmadel, N.M. *et al.* (2018) Woody debris is related to reach-scale hotspots of lowland

stream ecosystem respiration under baseflow conditions. *Ecohydrology*, **11**, e1952.

- Bocchiola, D., Rulli, M.C. and Rosso, R. (2008) A flume experiment on the formation of wood jams in rivers. *Water Resources Research*, **44**(2).
- Boddy, L. and Swift, M.J. (1983) Wood decomposition in an abandoned beech and oak coppiced woodland in SE England: I. Patterns of wood-litter fall. *Holarctic Ecology*, 6(3), 320–332.
- Botkin, D.B., Janak, J.F. and Wallis, J.R. (1972) Some ecological consequences of a computer model of forest growth. *Journal of Ecology*, **60**(3), 849–872.
- Bouwes, N., Weber, N., Jordan, C.E., Saunders, W.C., Tattam, I.A., Volk, C. *et al.* 2016. Ecosystem experiment reveals benefits of natural and simulated beaver dams to a threatened population of steelhead (Oncorhynchus mykiss). *Scientific Reports*, **6**(1).
- Bragg, D.C. (2000) Simulating catastrophic and individualistic large woody debris recruitment for a small riparian system. *Ecology*, **81**(5), 1383–1394.
- Braudrick, C.A., Grant, G.E., Ishikawa, Y. and Ikeda, H. (1997) Dynamics of wood transport in streams: a flume experiment. *Earth Surface Processes and Landforms*, **22**(7), 669–683.
- Broadmeadow, S. and Nisbet, T.R. (2004) The effects of riparian forest management on the freshwater environment: a literature review of best management practice. *Hydrology and Earth System Sciences*, **8**(3), 286–305.
- Brooks, R.T., Nislow, K.H., Lowe, W.H., Wilson, M.K. and King, D.I. (2012) Forest succession and terrestrial–aquatic biodiversity in small forested watersheds: a review of principles, relationships and implications for management. *Forestry*, **85**(3), 315–328.
- Busing, R.T. and Solomon, A.M. (2004) A Comparison of Forest Survey Data with Forest Dynamics Simulators FORCLIM and ZELIG along Climatic Gradients in the Pacific Northwest. Reston, VA: US Geological Survey, US Department of the Interior.
- Christensen, M., Hahn, K., Mountford, E.P., Ódor, P., Standovár, T., Rozenbergar, D. *et al.* (2005) Dead wood in European beech (Fagus sylvatica) forest reserves. *Forest Ecology and Management*, **210**(1–3), 267–282.
- Collins, B.D., Montgomery, D.R., Fetherston, K.L. and Abbe, T.B. (2012) The floodplain large-wood cycle hypothesis: a mechanism for the physical and biotic structuring of temperate forested alluvial valleys in the North Pacific coastal ecoregion. *Geomorphology*, **139–140**, 460–470.
- Collins, B.D., Montgomery, D.R. and Haas, A.D. (2002) Historical changes in the distribution and functions of large wood in Puget Lowland rivers. *Canadian Journal of Fisheries and Aquatic Sciences*, **59**(1), 66–76.
- Cooper, J.R., Gilliam, J.W., Daniels, R.B. and Robarge, W.P. (1987) Riparian areas as filters for agricultural sediment. *Soil Science Society of America Journal*, **51**(2), 416–420.
- Cordova, J.M., Rosi-Marshall, E.J., Yamamuro, A.M. and Lamberti, G.A. (2007) Quantity, controls and functions of

large woody debris in Midwestern USA streams. *River Research and Applications*, **23**(1), 21–33.

Daniels, R.B. and Gilliam, J.W. (1996) Sediment and chemical load reduction by grass and riparian filters. *Soil Science Society of America Journal*, **60**(1), 246–251.

Davidson, S., MacKenzie, L. and Eaton, B. (2015) Large wood transport and jam formation in a series of flume experiments. *Water Resources Research*, **51**(12), 10065–10077.

Davidson, S.L. and Eaton, B.C. (2013) Modeling channel morphodynamic response to variations in large wood: implications for stream rehabilitation in degraded watersheds. *Geomorphology*, **202**, 59–73.

Décamps, H., Fortune, M., Gazelle, F. and Pautou, G. (1988) Historical influence of man on the riparian dynamics of a fluvial landscape. *Landscape Ecology*, **1**(3), 163–173.

Defra (2007). Making Space for Water: Taking Forward a New Government Strategy for Flood and Coastal Erosion Risk Management Encouraging and Incentivising Increased Resilience to Flooding. London: Department for Food and Rural Affairs.

Dixon, S.J. (2016) A dimensionless statistical analysis of logjam form and process. *Ecohydrology*, **9**(6), 1117–1129.

Dixon, S.J. and Sear, D.A. (2014) The influence of geomorphology on large wood dynamics in a lowgradient headwater stream. *Water Resources Research*, **50**(12), 9194–9210.

Dixon, S.J., Sear, D.A., Odoni, N.A., Sykes, T. and Lane, S.N. (2016) The effects of river restoration on catchment scale flood risk and flood hydrology. *Earth Surface Processes and Landforms*, 41(7), 997–1008.

Dugdale, S.J., Malcolm, I.A., Kantola, K. and Hannah, D.M. (2018) Stream temperature under contrasting riparian forest cover: understanding thermal dynamics and heat exchange processes. *Science of The Total Environment*, **610**, 1375–1389.

Fisher, G.B., Magilligan, F.J., Kaste, J.M. and Nislow, K.H. (2010) Constraining the timescales of sediment sequestration associated with large woody debris using cosmogenic ⁷Be. *Journal of Geophysical Research*, **115**(F1), 1–19.

Fonda, R.W. (1974) Forest succession in relation to river terrace development in Olympic National Park, Washington. *Ecology*, **55**(5), 927–942.

Franklin, J. F., Cromack Jr, K., Denison, W., McKee, A., Maser, C., Sedell, J. R.*et al.*1981. Ecological Characteristics of old-Growth Douglas-Fir Forests.
Corvallis, OR: 118, U.S.D.A. Forest Service, Pacific Northwest Forest and Range Experimental Station.

Garner, G., Malcolm, I.A., Sadler, J.P. and Hannah, D.M. (2017) The role of riparian vegetation density, channel orientation and water velocity in determining river temperature dynamics. *Journal of Hydrology*, **553**, 471–485.

Garner, G., Malcolm, I.A., Sadler, J.P., Millar, C.P. and Hannah, D.M. (2015) Inter-annual variability in the effects of riparian woodland on micro-climate, energy exchanges and water temperature of an upland Scottish stream. *Hydrological Processes*, **29**(6), 1080–1095. Ghavasieh, A.R., Poulard, C. and Paquier, A. (2006) Effect of roughened strips on flood propagation: assessment on representative virtual cases and validation. *Journal of Hydrology*, **318**(1), 121–137.

Gregory, K.J., Gurnell, A.M. and Hill, C.T. (1985) The permanence of debris dams related to river channel processes. *Hydrological Sciences Journal-Journal Des Sciences Hydrologiques*, **30**(3), 371–381.

Gregory, S.V., Boyer, K.L. and Gurnell, A.M. (2003). *Ecology* and Management of Wood in World Rivers, International Conference of Wood in World Rivers. Bethesda, MD: American Fisheries Society.

Gregory, S.V., Swanson, F.J., McKee, W.A. and Cummins, K.W. (1991) An ecosystem perspective of riparian zones. *Bioscience*, **41**(8), 540–551.

Gurnell, A.M. (2014) Plants as river system engineers. *Earth* Surface Processes and Landforms, **39**(1), 4–25.

Gurnell, A.M., Gregory, K.J. and Petts, G.E. (1995) The role of coarse woody debris in forest aquatic habitats: implications for management. *Aquatic Conservation: Marine and Freshwater Ecosystems*, **5**(2), 143–166.

Gurnell, A.M., Piegay, H., Swanson, F.J. and Gregory, S.V. (2002) Large wood and fluvial processes. *Freshwater Biology*, **47**(4), 601–619.

Gurnell, A.M. and Sweet, R. (1998) The distribution of large woody debris accumulations and pools in relation to woodland stream management in a small, low-gradient stream. *Earth Surface Processes and Landforms*, **23**(12), 1101–1121.

Hanson, J.S., Malanson, G.P. and Armstrong, M.P. (1990) Landscape fragmentation and dispersal in a model of riparian forest dynamics. *Ecological Modelling*, **49**(3), 277–296.

Harmon, M.E., Franklin, J.F., Swanson, F.J., Sollins, P.,
Gregory, S.V., Lattin, J.D. *et al.* (1986) Ecology of coarse woody debris in temperate ecosystems. In: MacFadyen,
A. and Ford, E.D. (Eds.) *Advances in Ecological Research*. London: Academic Press, pp. 133–302.

Hawk, G.M. and Zobel, D.B. (1974) Forest succession on alluvial land forms of the McKenzie River valley, Oregon. *Northwest Science*, **48**(4), 245–265.

Hedman, C.W., Van Lear, D.H. and Swank, W.T. (1996) In-stream large woody debris loading and riparian forest seral stage associations in the southern Appalachian Mountains. *Canadian Journal of Forest Research*, **26**(7), 1218–1227.

Hély, C., Bergeron, Y. and Flannigan, M.D. (2000) Coarse woody debris in the southeastern Canadian boreal forest: composition and load variations in relation to stand replacement. *Canadian Journal of Forest Research*, **30**(5), 674–687.

Hilt, D.E. and Teck, R.M. (1989) NE-TWIGS: an individual-tree growth and yield projection system for the northeastern United States. *The Compiler*, **7**(2), 10–16.

Hogan, D.L. (1987) The influence of large organic debris on channel recovery in the Queen Charlotte Islands, British Columbia, Canada. In: Beschta, R.L., Blinn, T., Grant, G., Swanson, F.J. and Ice, G.G (Eds.) *Erosion and* *Sedimentation in the Pacific Rim.* Wallingford, Oxfordshire: International Association of Hydrological Sciences.

Hough-Snee, N., Kasprak, A., Rossi, R.K., Bouwes, N., Roper, B.B. and Wheaton, J.M. (2016) Hydrogeomorphic and biotic drivers of instream wood differ across sub-basins of the Columbia River Basin, USA. *River Research and Applications*, **32**(6), 1302–1315.

Huber, M.O., Eastaugh, C.S., Gschwantner, T., Hasenauer, H., Kindermann, G., Ledermann, T. *et al.* (2013)
Comparing simulations of three conceptually different forest models with National Forest Inventory data. *Environmental Modelling & Software*, **40**, 88–97.

Huff, M.H. (1984) Post-fire succession in the Olympic Mountains, Washington: Forest vegetation, fuels and avifauna. PhD, Seattle, WA, University of Washington.

Jeffries, R., Darby, S.E. and Sear, D.A. (2003) The influence of vegetation and organic debris on flood-plain sediment dynamics: case study of a low-order stream in the New Forest, England. *Geomorphology*, **51**(1–3), 61–80.

Johnson, S.L., Rodgers, J.D., Solazzi, M.F. and Nickelson, T.E. (2005) Effects of an increase in large wood on abundance and survival of juvenile salmonids (Oncorhynchus spp.) in an Oregon coastal stream. *Canadian Journal of Fisheries and Aquatic Sciences*, **62**(2), 412–424.

Jones, E.B.D., Helfman, G.S., Harper, J.O. and Bolstad, P.V. (1999) Effects of riparian forest removal on fish assemblages in Southern Appalachian streams. *Conservation Biology*, **13**(6), 1454–1465.

Kasprak, A., Magilligan, F.J., Nislow, K.H. and Snyder, N.P. (2012) A Lidar-derived evaluation of watershed-scale large woody debris sources and recruitment mechanisms: Coastal Maine, USA. *River Research and Applications*, **28**(9), 1462–1476.

Keeton, W.S., Kraft, C.E. and Warren, D.R. (2007) Mature and old-growth riparian forests: structure, dynamics, and effects on Adirondack stream habitats. *Ecological Applications*, **17**(3), 852–868.

Keller, E.A., MacDonald, A., Tally, T. and Merritt, N.J. (1995) Effects of large organic debris on channel morphology and sediment storage in selected tributaries of Redwood Creek. In: Nolan, K.M., Kelsey, H.M. and Marron, D.C. (Eds.) *Geomorphic Processes and Aquatic Habitat in the Redwood Creek Drainage Basin*. Washington, DC: U.S. Geological Survey Profesional Paper. USGS, p. 29.

Kitts, D.R. (2010) The Hydraulic and Hydrological Performance of Large Wood Accumulations in a Low-order Forest Stream. Southampton: School of Geography, University of Southampton.

Kupfer, J.A. and Malanson, G.P. (1993) Observed and modeled directional change in riparian forest composition at a cutbank edge. *Landscape Ecology*, **8**(3), 185–199.

Lambert, R.L., Lang, G.E. and Reiners, W.A. (1980) Loss of mass and chemical change in decaying boles of a subalpine balsam fir forest. *Ecology*, **61**(6), 1460–1473.

Lane, S.N. (2017) Natural flood management. Wiley Interdisciplinary Reviews: Water, **4**(3), e1211. Laser, M. (2007). A Framework for Process-based Restoration: Riparian Function and Large Woody Debris Dynamics in an Atlantic Salmon River in Maine. Keene, NH: Antioch University New England, pp. 213.

Lester, A.M., Beatty, I.D. and Nislow, K.H. (2003) Upland and Riparian Northeastern Coarse Woddy Debris (NE-CWD) Model: User's Guide. Amherst, MA: University of Massachusetts.

Liu, Z.J. and Malanson, G.P. (1992) Long-term cyclic dynamics of simulated riparian forest stands. *Forest Ecology and Management*, **48**(3–4), 217–231.

Lombardi, F.L.F., Klopcic, M., Di Martino, P., Tognetti, R.T.R., Chirici, G., Boncina, A. *et al.* (2011) Comparison of forest stand structure and management of silver fir–European beech forests in the Central Apennines, Italy and in the Dinaric Mountains, Slovenia. *Plant Biosystems*, **1**, 114–123.

Lorimer, C.G. and Halpin, C.R. (2014) Classification and dynamics of developmental stages in late-successional temperate forests. *Forest Ecology and Management*, **334**, 344–357.

Lowrance, R., Altier, L.S., Newbold, J.D., Schnabel, R.R., Groffman, P.M., Denver, J.M. *et al.* (1997) Water quality functions of riparian forest buffers in Chesapeake Bay watersheds. *Environmental Management*, **21**(5), 687–712.

Manga, M. and Kirchner, J.W. (2000) Stress partitioning in streams by large woody debris. *Water Resources Research*, **36**(8), 2373–2379.

Meleason, M.A. (2001) A simulation model of wood dynamics in pacific northwest streams. PhD, Corvallis, OR, Oregon State University.

Meleason, M.A., Davies-Colley, R.J. and Hall, G.M.J. (2007) Characterizing the variability of wood in streams: simulation modelling compared with multiple-reach surveys. *Earth Surface Processes and Landforms*, **32**(8), 1164–1173.

Meleason, M.A., Gregory, S.V. and Bolte, J.P. (2003) Implications of riparian management strategies on wood in streams of the Pacific Northwest. *Ecological Applications*, **13**(5), 1212–1221.

Mikac, S., Klopf, M., Anić, I. and Hasenauer, H. (2013) Using the tree growth model MOSES to assess the dynamics of Dinaric old-growth mixed beech–fir forest ecosystems. *Plant Biosystems*, **117**(3), 664–671.

Millington, C.E. and Sear, D.A. (2007) Impacts of river restoration on small-wood dynamics in a low-gradient headwater stream. *Earth Surface Processes and Landforms*, **32**, 1204-1218.

Mondal, S. and Patel, P.P. (2018) Examining the utility of river restoration approaches for flood mitigation and channel stability enhancement: a recent review. *Environmental Earth Sciences*, **77**(5), 195.

Montgomery, D.R., Collins, B.D., Buffington, J.M. and Abbe, T.B. (2003) Geomorphic effects of wood in rivers. In: Gregory, S.V., Boyer, K.L. and Gurnell, A.M. (Eds.) The Ecology and Management of Wood in World Rivers. Bethesda, MD: American Fisheries Society Symposium, pp. 21–47. Naiman, R.J. and Décamps, H. (1997) The ecology of interfaces: riparian zones. *Annual Review of Ecology and Systematics*, **28**(1), 621–658.

Naiman, R.J., Fetherston, K.L., McKay, S.J. and Chen, J. (1998) Riparian forests. In: Naiman, R.J. and Bilby, R.E. (Eds.) *River Ecology and Management: Lessons from the Pacific Coastal Ecoregion*. New York: Springer-Verlag, pp. 289–323.

Nanson, G.C. and Beach, H.F. (1977) Forest succession and sedimentation on a meandering-river floodplain, Northeast British Columbia, Canada. *Journal of Biogeography*, **4**(3), 229–251.

Nierenberg, T.R. and Hibbs, D.E. (2000) A characterization of unmanaged riparian areas in the central Coast Range of western Oregon. *Forest Ecology and Management*, **129**(1), 195–206.

Nilsson, C., Riis, T., Sarneel, J.M. and Svavarsdóttir, K. (2018) Ecological restoration as a means of managing inland flood hazards. *BioScience*, **68**(2), 89–99.

Nislow, K.H. (2005) Forest change and stream fish habitat: lessons from 'Olde'and New England. *Journal of Fish Biology*, **67**(sB), 186–204.

Nislow, K.H. (2010) Riparian management: alternative paradigms and implications for wild salmon. In: Kemp, P. (Ed.) *Salmonid Fisheries: Freshwater Habitat Management*. Chichester: John Wiley & Sons, pp. 164–182.

Nuttle, T. and Haefner, J.W. (2007) Design and validation of a spatially explicit simulation model for bottomland hardwood forests. *Ecological Modelling*, **200**(1–2), 20–32.

Ouellet, V., Gibson, E.E., Daniels, M.D. and Watson, N.A. (2017) Riparian and geomorphic controls on thermal habitat dynamics of pools in a temperate headwater stream. *Ecohydrology*, **10**(8), e1891.

Pabst, R.J. and Spies, T.A. (1999) Structure and composition of unmanaged riparian forests in the coastal mountains of Oregon, USA. *Canadian Journal of Forest Research*, **29**(10), 1557–1573.

Pearlstine, L., McKellar, H. and Kitchens, W. (1985) Modelling the impacts of a river diversion on bottomland forest communities in the Santee River floodplain, South Carolina. *Ecological Modelling*, 29(1), 283–302.

Peterjohn, W.T. and Correll, D.L. (1984) Nutrient dynamics in an agricultural watershed: observations on the role of a riparian forest. *Ecology*, **65**(5), 1466–1475.

Peterken, G.F. and Hughes, F.M.R. (1995) Restoration of floodplain forests in Britain. *Forestry*, **68**(3), 187–202.

Phipps, R.L. (1979) Simulation of wetlands forest vegetation dynamics. *Ecological Modelling*, **7**(4), 257–288.

Piégay, H. and Gurnell, A.M. (1997) Large woody debris and river geomorphological pattern: examples from S.E.

France and S. England. *Geomorphology*, **19**(1–2), 99–116. Polvi, L.E. and Wohl, E. (2013) Biotic drivers of stream planform: implications for understanding the past and

restoring the future. *BioScience*, **63**(6), 439–452.

Randle, T. (2000) *Techncial manual for GROMIT (Growth model for individual trees)*. Surrey, UK: Forest Research, Forestry Commission, Alice Holt.

Reilly, M.J. and Spies, T.A. (2015) Regional variation in stand structure and development in forests of Oregon, Washington, and inland Northern California. *Ecosphere*, 6(10), 1–27.

Richmond, A.D. and Fauseh, K.D. (1995) Characteristics and function of large woody debris in subalpine Rocky Mountain streams in northern Colorado. *Canadian Journal of Fisheries and Aquatic Sciences*, **52**(8), 1789–1802.

Robertson, K.M. and Augspurger, C.K. (1999) Geomorphic processes and spatial patterns of primary forest succession on the Bogue Chitto River, USA. *Journal of Ecology*, **87**(6), 1052–1063.

Sacket, S.S. (1979) Natural Fuel Loadings in a Ponderosa Pine and Mixed Conifer Forests of the Southwest. Fort Collins, CO: Rocky Mountain Forest and Range Experimental Station

Sear, D.A., Millington, C.E., Kitts, D.R. and Jeffries, R. (2010) Logjam controls on channel: floodplain interactions in wooded catchments and their role in the formation of multi-channel patterns. *Geomorphology*, **116**(3–4), 305–319.

Shields, F.D. Jr and Gray, D.H. (1992) Effects of woody vegetation on sandy levee integrity. JAWRA Journal of the American Water Resources Association, 28(5), 917–931.

Shifley, S.R., Aguilar, F.X., Song, N., Stewart, S.I., Nowak, D.J., Gormanson, D.D. *et al.* 2012. *Forests of the Northern United States*. Newtown Square, PA: U.S. Department of Agriculture, Forest Service, Northern Research Station.

Shugart, H.H. and West, D.C. (1977) Development of an Appalachian deciduous forest succession model and its application to assessment of the impact of the chestnut blight. *Journal of Environmental Management*, **5**, 161–179.

Smith, W.B., Miles, P.D., Perry, C.H. and Pugh, S.A. (2009) Forest Resources of the United States. Washington, DC: U.S. Department of Agriculture, Forest Service.

Sutton-Grier, A.E., Wright, J.P. and Richardson, C.J. (2013) Different plant traits affect two pathways of riparian nitrogen removal in a restored freshwater wetland. *Plant and Soil*, **365**(1–2), 41–57.

Swanson, F.J., Bryant, M.D., Lienkaemper, G.W. and Sedell, J.R. (1984). Organic Debris in Small Streams, Prince of Wales Island, Southeast Alaska, Pacific Northwest Forest and Range Experimental Station. Portland, OR: USDA.

Thomas, H. and Nisbet, T.R. (2007) An assessment of the impact of floodplain woodland on flood flows. *Water and Environment Journal*, **21**(2), 114–126.

Thomas, H. and Nisbet, T.R. (2012) Modelling the hydraulic impact of reintroducing large woody debris into watercourses. *Journal of Flood Risk Management*, **5**(2), 164–174.

Toews, D.A.A. and Moore, M.K. (1982) *The effects of streamside logging on large organic debris in Carnation Creek*. Vancouver, British Columbia: Ministry of Forestry.

- Valett, H.M., Crenshaw, C.L. and Wagner, P.F. (2002) Stream nutrient uptake, forest succession, and biogeochemical theory. *Ecology*, **83**(10), 2888–2901.
- Van Pelt, R., O'Keefe, T.C., Latterell, J.J. and Naiman, R.J. (2006) Riparian forest stand development along the Queets river in Olympic National Park, Washington. *Ecological Monographs*, **76**(2), 277–298.
- Wang, L., Duggin, J.A. and Nie, D. (2012) Nitrate–nitrogen reduction by established tree and pasture buffer strips associated with a cattle feedlot effluent disposal area near Armidale, NSW Australia. *Journal of Environmental Management*, **99**, 1–9.
- Warren, D.R., Keeton, W.S., Kiffney, P.M., Kaylor, M.J., Bechtold, H.A. and Magee, J. (2016) Changing forests changing streams: riparian forest stand development and ecosystem function in temperate headwaters. *Ecosphere*, **7**(8), e01435.

- Warren, D.R., Kraft, C.E., Keeton, W.S., Nunery, J.S. and Likens, G.E. (2009) Dynamics of wood recruitment in streams of the northeastern US. *Forest Ecology and Management*, **258**(5), 804–813.
- Wohl, E.E. and Jaeger, K.L. (2009) A conceptual model for the longitudinal distribution of wood in mountain streams. *Earth Surface Processes and Landforms*, **34**(3), 329–344.
- Wohl, E.E. and Scott, D.N. (2017) Wood and sediment storage and dynamics in river corridors. *Earth Surface Processes and Landforms*, **42**(1), 5–23.

Supporting Information

Additional supporting information may be found in the online version of this article at the publisher's web site.